# **Conway and Mattly Ranches Conservation Easement**

**BASELINE DOCUMENTATION REPORT** 

#### PROPERTY PHOTOGRAPHS





Location: Conway Ranch (Main Area without Aquaculture Area or Subdivision)		
Photopoint: 1a	Bearing: E	
<b>Details:</b> SW property corner		
<b>Latitude</b> : 38.058031°	<b>Longitude:</b> -119.168614°	
Photographer: Aaron Johnson	Date Captured: 5/21/2014	





<b>Location:</b> Conway Ranch (Main Area)	
Photopoint: 1b	Bearing: N
<b>Details:</b> SW property corner	
<b>Latitude</b> : 38.058031°	<b>Longitude:</b> -119.168614°
Photographer: Aaron Johnson	Date Captured: 5/21/2014





<b>Location:</b> Conway Ranch (Main Area))	
Photopoint: 1c	Bearing: NE
<b>Details:</b> SW property corner	
<b>Latitude</b> : 38.058031°	<b>Longitude:</b> -119.168614°
Photographer: Aaron Johnson	Date Captured: 5/21/2014





Location: Conway Ranch (Main Area)		
Photopoint: 2	Bearing: N	
<b>Details:</b> Powerlines at southern property boundary near SW corner		
<b>Latitude</b> : 38.058029°	<b>Longitude:</b> -119.168092°	
Photographer: Aaron Johnson	Date Captured: 5/21/2014	





Location: Conway Ranch (Main Area)		
Photopoint: 3	Bearing: N	
<b>Details:</b> Road at southern property boundary near SW corner		
<b>Latitude</b> : 38.058029°	<b>Longitude:</b> -119.168092°	
Photographer: Aaron Johnson	Date Captured: 5/21/2014	





Location: Conway Ranch (Main Area)		
Photopoint: 4a	Bearing: SW	
<b>Details:</b> Junction of roads on SW portion of property		
<b>Latitude</b> : 38.058334°	<b>Longitude:</b> -119.167483°	
Photographer: Aaron Johnson	Date Captured: 5/21/2014	





Location: Conway Ranch (Main Area)		
Photopoint: 4b	Bearing: SW	
<b>Details:</b> Road leading to Highway 395 on SW portion of property		
<b>Latitude</b> : 38.058334°	<b>Longitude:</b> -119.167483°	
Photographer: Aaron Johnson	Date Captured: 5/21/2014	





Location: Conway Ranch (Main Area)		
Photopoint: 4c	Bearing: SW	
<b>Details:</b> Road leading NW on SW portion of property		
<b>Latitude</b> : 38.058334°	<b>Longitude:</b> -119.167483°	
Photographer: Aaron Johnson	Date Captured: 5/21/2014	

#### **Conway & Mattly Ranches Conservation Easement**

Stewardship Program





Location: Conway Ranch (Main Area)		
Photopoint: 5	Bearing: W	
<b>Details:</b> Road leading from Highway 395 to SW portion of property		
<b>Latitude</b> : 38.058539°	<b>Longitude:</b> - 119.167027°	
Photographer: Aaron Johnson	Date Captured: 5/21/2014	





Location: Conway Ranch (Main Area)		
Photopoint: 6a	Bearing: N	
<b>Details:</b> Highway 395 at southern property boundary		
<b>Latitude</b> : 38.058024°	<b>Longitude:</b> -119.166783°	
Photographer: Aaron Johnson	Date Captured: 5/21/2014	

#### **Conway & Mattly Ranches Conservation Easement**

Stewardship Program





Location: Conway Ranch (Main Area)		
Photopoint: 6b	Bearing: W	
<b>Details:</b> Highway 395 at southern property boundary		
<b>Latitude</b> : 38.058024°	<b>Longitude:</b> -119.166783°	
Photographer: Aaron Johnson	Date Captured: 5/21/2014	





Location: Conway Ranch (Main Area)		
Photopoint: 6c	Bearing: E	
<b>Details:</b> Highway 395 at southern property boundary		
<b>Latitude</b> : 38.058024°	<b>Longitude:</b> -119.166783°	
Photographer: Aaron Johnson	Date Captured: 5/21/2014	





Location: Conway Ranch (Main Area)		
Photopoint: 7a	Bearing: W	
<b>Details:</b> View across Highway 395 near southern property boundary		
<b>Latitude</b> : 38.058188°	<b>Longitude:</b> -119.166422°	
Photographer: Aaron Johnson	Date Captured: 5/21/2014	





Location: Conway Ranch (Main Area)		
Photopoint: 7b	Bearing: N	
<b>Details:</b> View along Highway 395 near southern property boundary		
<b>Latitude</b> : 38.058188°	<b>Longitude:</b> -119.166422°	
Photographer: Aaron Johnson	Date Captured: 5/21/2014	





Location: Conway Ranch (Main Area)	
Photopoint: 7c	Bearing: E
<b>Details:</b> View along fence line near southern property boundary	
<b>Latitude</b> : 38.058188°	<b>Longitude:</b> -119.166422°
Photographer: Aaron Johnson	Date Captured: 5/21/2014





Location: Conway Ranch (Main Area)		
Photopoint: 7d	Bearing: N	
<b>Details:</b> Road on property parallel to 395 east of the highway near southern property boundary		
<b>Latitude</b> : 38.058188°	<b>Longitude:</b> -119.166422°	
Photographer: Aaron Johnson	Date Captured: 5/21/2014	





Location: Conway Ranch (Main Area)		
Photopoint: 8a	Bearing: N	
<b>Details:</b> View of main meadows on northern Conway Ranch		
<b>Latitude</b> : 38.058021°	<b>Longitude:</b> -119.165921°	
Photographer: Aaron Johnson	Date Captured: 5/21/2014	





Location: Conway Ranch (Main Area)		
Photopoint: 8b	Bearing: NE	
<b>Details:</b> View of main meadows on northern Conway Ranch		
<b>Latitude</b> : 38.058188°	<b>Longitude:</b> -119.166422°	
Photographer: Aaron Johnson	Date Captured: 5/21/2014	





Location: Conway Ranch (Main Area)		
Photopoint: 8c	Bearing: E	
<b>Details:</b> View along southern property boundary		
<b>Latitude</b> : 38.058188°	<b>Longitude:</b> -119.166422°	
Photographer: Aaron Johnson	Date Captured: 5/21/2014	

#### **Conway & Mattly Ranches Conservation Easement**

Stewardship Program





Location: Conway Ranch (Main Area)		
Photopoint: 9a	Bearing: N	
<b>Details:</b> Irrigation ditch at southern property boundary		
<b>Latitude</b> : 38.058018°	<b>Longitude:</b> -119.164965°	
Photographer: Aaron Johnson	Date Captured: 6/12/2014	





Location: Conway Ranch (Main Area)	
Photopoint: 9b	Bearing: E
<b>Details:</b> View along fence line near southern property boundary	
<b>Latitude</b> : 38.058018°	<b>Longitude:</b> -119.164965°
Photographer: Aaron Johnson	Date Captured: 6/12/2014

#### **Conway & Mattly Ranches Conservation Easement**

Stewardship Program





Location: Conway Ranch (Main Area)		
Photopoint: 9c	Bearing: W	
<b>Details:</b> View along fence line near southern property boundary		
<b>Latitude</b> : 38.058018°	<b>Longitude:</b> -119.164965°	
Photographer: Aaron Johnson	Date Captured: 6/12/2014	





Location: Conway Ranch (Main Area)		
Photopoint: 9d	Bearing: S	
<b>Details:</b> Irrigation ditch clearing activity ends, powerline in white PVC shown		
<b>Latitude</b> : 38.058018°	<b>Longitude:</b> -119.164965°	
Photographer: Aaron Johnson	Date Captured: 6/12/2014	





Location: Conway Ranch (Main Area)		
Photopoint: 10a	Bearing: N	
<b>Details:</b> Road enters property near southern boundary		
<b>Latitude</b> : 38.058011°	<b>Longitude:</b> -119.162897°	
Photographer: Aaron Johnson	<b>Date Captured:</b> 6/12/2014	





Location: Conway Ranch (Main Area)	
Photopoint: 10b	Bearing: W
<b>Details:</b> Fence line near southern property boundary	
<b>Latitude</b> : 38.058011°	<b>Longitude:</b> -119.162897°
Photographer: Aaron Johnson	<b>Date Captured:</b> 6/12/2014





Location: Conway Ranch (Main Area)	
Photopoint: 10c	Bearing: E
<b>Details:</b> Fence line near southern property boundary	
<b>Latitude</b> : 38.058011°	<b>Longitude:</b> -119.162897°
Photographer: Aaron Johnson	<b>Date Captured:</b> 6/12/2014





Location: Conway Ranch (Main Area)	
Photopoint: 11a	Bearing: W
<b>Details:</b> Debris near sheep bedding grounds	
<b>Latitude</b> : 38.059494°	<b>Longitude:</b> -119.163318°
Photographer: Aaron Johnson	Date Captured: 9/19/2014





Location: Conway Ranch (Main Area)	
Photopoint: 11b	Bearing: NE
<b>Details:</b> Cement pad near sheep bedding grounds	
<b>Latitude</b> : 38.059494°	<b>Longitude:</b> -119.163318°
Photographer: Aaron Johnson	<b>Date Captured:</b> 9/19/2014





Location: Conway Ranch (Main Area)	
Photopoint: 11c	Bearing: N
<b>Details:</b> Two track road leading to sheep bedding grounds from 395	
<b>Latitude</b> : 38.059494°	<b>Longitude:</b> -119.163318°
Photographer: Aaron Johnson	Date Captured: 9/19/2014





Location: Conway Ranch (Main Area)	
Photopoint: 11d	Bearing: S
<b>Details:</b> Two track road leading to sheep bedding grounds from 395	
<b>Latitude</b> : 38.059494°	<b>Longitude:</b> -119.163318°
Photographer: Aaron Johnson	Date Captured: 9/19/2014





<b>Location:</b> Conway Ranch (Main Area)	
Photopoint: 12a	Bearing: N
<b>Details:</b> Sheep bedding grounds	
<b>Latitude</b> : 38.060156°	<b>Longitude:</b> -119.163669°
Photographer: Aaron Johnson	Date Captured: 9/19/2014





<b>Location:</b> Conway Ranch (Main Area)	
Photopoint: 12b	Bearing: E
<b>Details:</b> Sheep bedding grounds	
<b>Latitude</b> : 38.060156°	<b>Longitude:</b> -119.163669°
Photographer: Aaron Johnson	Date Captured: 9/19/2014





<b>Location:</b> Conway Ranch (Main Area)	
Photopoint: 12c	Bearing: S
<b>Details:</b> Sheep bedding grounds	
<b>Latitude</b> : 38.060156°	<b>Longitude:</b> -119.163669°
Photographer: Aaron Johnson	<b>Date Captured:</b> 9/19/2014





Location: Conway Ranch (Main Area)	
Photopoint: 12d	Bearing: W
<b>Details:</b> Sheep bedding grounds	
<b>Latitude</b> : 38.060156°	<b>Longitude:</b> -119.163669°
Photographer: Aaron Johnson	Date Captured: 9/19/2014





Location: Conway Ranch (Main Area)	
Photopoint: 13a	Bearing: N
<b>Details:</b> View of meadows from southern property boundary.	
<b>Latitude</b> : 38.058004°	<b>Longitude:</b> -119.161021°
Photographer: Aaron Johnson	Date Captured: 6/12/2014

#### **Conway & Mattly Ranches Conservation Easement**

Stewardship Program





Location: Conway Ranch (Main Area)		
Photopoint: 13b	Bearing: W	
<b>Details:</b> Fence line near southern property boundary.		
<b>Latitude</b> : 38.058004°	<b>Longitude:</b> -119.161021°	
Photographer: Aaron Johnson	Date Captured: 6/12/2014	





Location: Conway Ranch (Main Area)		
Photopoint: 13c	Bearing: W	
<b>Details:</b> Fence line near southern property boundary. View of Wilson Creek.		
<b>Latitude</b> : 38.058004°	<b>Longitude:</b> -119.161021°	
Photographer: Aaron Johnson	Date Captured: 6/12/2014	





Location: Conway Ranch (Main Area)		
Photopoint: 14a	Bearing: N	
<b>Details:</b> Wilson creek near southern property boundary.		
<b>Latitude</b> : 38.058001°	<b>Longitude:</b> -119.160233°	
Photographer: Aaron Johnson	Date Captured: 6/12/2014	





Location: Conway Ranch (Main Area)		
Photopoint: 14b	Bearing: W	
<b>Details:</b> Fence near southern property boundary from Wilson creek.		
<b>Latitude</b> : 38.058001°	<b>Longitude:</b> -119.160233°	
Photographer: Aaron Johnson	Date Captured: 6/12/2014	





Location: Conway Ranch (Main Area)		
Photopoint: 14c	Bearing: E	
<b>Details:</b> Wilson Creek at southern property boundary.		
<b>Latitude</b> : 38.058001°	<b>Longitude:</b> -119.160233°	
Photographer: Aaron Johnson	Date Captured: 6/12/2014	





Location: Conway Ranch (Main Area)		
Photopoint: 15	Bearing: SW	
<b>Details:</b> Cleared area formerly used for storage east of Aqua Area.		
<b>Latitude</b> : 38.058734°	<b>Longitude:</b> -119.153452°	
Photographer: Aaron Johnson	Date Captured: 9/19/2014	





Location: Conway Ranch (Main Area)		
Photopoint: 16a	Bearing: N	
<b>Details:</b> Meadow north of irrigation ditch leading to subdivision		
<b>Latitude</b> : 38.058213°	<b>Longitude:</b> -119.152683°	
Photographer: Aaron Johnson	Date Captured: 6/12/2014	

#### **Conway & Mattly Ranches Conservation Easement**

Stewardship Program





Location: Conway Ranch (Main Area)		
Photopoint: 16b	Bearing: S	
<b>Details:</b> Irrigation ditch leading to subdivision and meadow		
<b>Latitude</b> : 38.058213°	<b>Longitude:</b> -119.152683°	
Photographer: Aaron Johnson	Date Captured: 6/12/2014	





Location: Conway Ranch (Main Area)		
Photopoint: 16c	Bearing: W	
<b>Details:</b> Irrigation ditch leading to subdivision and meadow		
<b>Latitude</b> : 38.058213°	<b>Longitude:</b> -119.152683°	
Photographer: Aaron Johnson	Date Captured: 6/12/2014	





Location: Conway Ranch (Main Area)		
Photopoint: 17a	Bearing: S	
<b>Details:</b> NE corner of area of ranch between Aqua and Subdivision		
<b>Latitude</b> : 38.057999°	<b>Longitude:</b> -119.150427°	
Photographer: Aaron Johnson	Date Captured: 9/19/2014	

#### **Conway & Mattly Ranches Conservation Easement**

Stewardship Program





Location: Conway Ranch (Main Area)		
<b>Photopoint:</b> 17b	Bearing: W	
<b>Details:</b> NE corner of area of ranch between Aqua and Subdivision		
<b>Latitude</b> : 38.057999°	<b>Longitude:</b> -119.150427°	
Photographer: Aaron Johnson	Date Captured: 6/20/2014	





Location: Conway Ranch (Main Area)		
Photopoint: 18a	Bearing: N	
<b>Details:</b> SE corner of area of ranch between Aqua and Subdivision		
<b>Latitude</b> : 38.054351°	<b>Longitude:</b> -119.150467°	
Photographer: Aaron Johnson	Date Captured: 9/19/2014	





Location: Conway Ranch (Main Area)		
Photopoint: 18b	Bearing: W	
<b>Details:</b> SE corner of area of ranch between Aqua and Subdivision		
<b>Latitude</b> : 38.054351°	<b>Longitude:</b> -119.150467°	
Photographer: Aaron Johnson	Date Captured: 9/19/2014	





Location: Conway Ranch (Main Area)		
Photopoint: 19	Bearing: NE	
<b>Details:</b> Area formerly used for parking/storage inside gate on area of ranch between Aqua and Subdivision		
<b>Latitude</b> : 38.054802°	<b>Longitude:</b> -119.150731°	
Photographer: Aaron Johnson	<b>Date Captured:</b> 9/19/2014	





Location: Conway Ranch (Main Area)		
Photopoint: 20a	Bearing: E	
<b>Details:</b> Gravel road leading from between Aqua and Subdivision areas		
<b>Latitude</b> : 38.054378°	<b>Longitude:</b> -119.151359°	
Photographer: Aaron Johnson	Date Captured: 9/19/2014	





Location: Conway Ranch (Main Area)		
Photopoint: 20b	Bearing: W	
<b>Details:</b> Gravel road leading from between Aqua and Subdivision areas		
<b>Latitude</b> : 38.054378°	<b>Longitude:</b> -119.151359°	
Photographer: Aaron Johnson	Date Captured: 9/19/2014	





Location: Conway Ranch (Main Area)		
Photopoint: 21a	Bearing: N	
<b>Details:</b> Two-track road at eastern property boundary		
<b>Latitude</b> : 38.060851°	<b>Longitude:</b> -119.15264°	
Photographer: Aaron Johnson	Date Captured: 6/12/2014	





Location: Conway Ranch (Main Area)		
Photopoint: 21b	Bearing: S	
<b>Details:</b> Two-track road at eastern property boundary		
<b>Latitude</b> : 38.060851°	<b>Longitude:</b> -119.15264°	
Photographer: Aaron Johnson	Date Captured: 6/12/2014	





Location: Conway Ranch (Main Area)		
Photopoint: 21c	Bearing: NW	
<b>Details:</b> Two-track road at eastern property boundary		
<b>Latitude</b> : 38.060851°	<b>Longitude:</b> -119.15264°	
Photographer: Aaron Johnson	Date Captured: 6/12/2014	

#### **Conway & Mattly Ranches Conservation Easement**

Stewardship Program





Location: Conway Ranch (Main Area)		
Photopoint: 22a	Bearing: W	
<b>Details:</b> Two-track road junction and old fence		
<b>Latitude</b> : 38.061545°	<b>Longitude:</b> -119.153523°	
Photographer: Aaron Johnson	Date Captured: 6/12/2014	





Location: Conway Ranch (Main Area)		
Photopoint: 22b	Bearing: W	
<b>Details:</b> Two-track road junction and old fence		
<b>Latitude</b> : 38.061545°	<b>Longitude:</b> -119.153523°	
Photographer: Aaron Johnson	Date Captured: 6/12/2014	





Location: Conway Ranch (Main Area)		
Photopoint: 23a	Bearing: N	
<b>Details:</b> View of Wilson Creek at eastern property boundary		
<b>Latitude</b> : 38.062281°	<b>Longitude:</b> -119.152617°	
Photographer: Aaron Johnson	Date Captured: 6/12/2014	

#### **Conway & Mattly Ranches Conservation Easement**

Stewardship Program





Location: Conway Ranch (Main Area)		
Photopoint: 23b	Bearing: NW	
<b>Details:</b> View of Wilson Creek at eastern property boundary		
<b>Latitude</b> : 38.062281°	<b>Longitude:</b> -119.152617°	
Photographer: Aaron Johnson	Date Captured: 6/12/2014	





Location: Conway Ranch (Main Area)		
Photopoint: 23c	Bearing: NW	
<b>Details:</b> View of Wilson Creek at eastern property boundary		
<b>Latitude</b> : 38.062281°	<b>Longitude:</b> -119.152617°	
Photographer: Aaron Johnson	Date Captured: 6/12/2014	





Location: Conway Ranch (Main Area)		
Photopoint: 24a	Bearing: SE	
<b>Details:</b> View of Wilson Creek at eastern property boundary		
<b>Latitude</b> : 38.063826°	<b>Longitude:</b> -119.153979°	
Photographer: Aaron Johnson	Date Captured: 9/19/2014	





Location: Conway Ranch (Main Area)		
Photopoint: 24a	Bearing: W	
<b>Details:</b> View of Wilson Creek at eastern property boundary		
<b>Latitude</b> : 38.063826°	<b>Longitude:</b> -119.153979°	
Photographer: Aaron Johnson	Date Captured: 9/19/2014	





Location: Conway Ranch (Main Area)		
Photopoint: 25	Bearing: N	
<b>Details:</b> View of road turn-around and parking area north of Wilson Creek		
<b>Latitude</b> : 38.064081°	<b>Longitude:</b> -119.154083°	
Photographer: Aaron Johnson	Date Captured: 9/19/2014	





Location: Conway Ranch (Main Area)		
Photopoint: 26a	Bearing: N	
<b>Details:</b> Two track road providing access to eastern portion of ranch and Wilson Creek		
<b>Latitude</b> : 38.06552°	<b>Longitude:</b> -119.153147°	
Photographer: Aaron Johnson	Date Captured: 9/19/2014	





Location: Conway Ranch (Main Area)		
Photopoint: 26b	Bearing: S	
<b>Details:</b> Two track road providing access to eastern portion of ranch and Wilson Creek		
<b>Latitude</b> : 38.06552°	<b>Longitude:</b> -119.153147°	
Photographer: Aaron Johnson	Date Captured: 9/19/2014	






Location: Conway Ranch (Main Area)		
Photopoint: 26c	Bearing: W	
<b>Details:</b> View over property from two track road providing access to eastern portion of ranch and Wilson Creek		
<b>Latitude</b> : 38.06552°	<b>Longitude:</b> -119.153147°	
Photographer: Aaron Johnson	Date Captured: 9/19/2014	





Location: Conway Ranch (Main Area)		
Photopoint: 26d	Bearing: SW	
<b>Details:</b> BLM vehicle closure sign on property near two track road providing access to eastern portion of ranch and Wilson Creek		
<b>Latitude</b> : 38.06552°	<b>Longitude:</b> -119.153147°	
Photographer: Aaron Johnson	Date Captured: 9/19/2014	





Location: Conway Ranch (Main Area)	
Photopoint: 27a	Bearing: W
<b>Details:</b> NE property corner, southern	
<b>Latitude</b> : 38.068897°	<b>Longitude:</b> -119.15251°
Photographer: Aaron Johnson	Date Captured: 9/19/2014





<b>Location:</b> Conway Ranch (Main Area)	
Photopoint: 27b	Bearing: S
<b>Details:</b> NE property corner, southern. Historic debris and fencing in area	
<b>Latitude</b> : 38.068897°	<b>Longitude:</b> -119.15251°
Photographer: Aaron Johnson	<b>Date Captured:</b> 9/19/2014





Location: Conway Ranch (Main Area)		
Photopoint: 28a	Bearing: S	
<b>Details:</b> Two track access road enters property		
<b>Latitude</b> : 38.068898°	<b>Longitude:</b> -119.152753°	
Photographer: Aaron Johnson	Date Captured: 9/19/2014	





Location: Conway Ranch (Main Area)	
Photopoint: 28b	Bearing: E
<b>Details:</b> Two track access road enters property	
<b>Latitude</b> : 38.068898°	<b>Longitude:</b> -119.152753°
Photographer: Aaron Johnson	Date Captured: 9/19/2014





Location: Conway Ranch (Main Area)		
Photopoint: 28c	Bearing: W	
<b>Details:</b> Two track access road enters property		
<b>Latitude</b> : 38.068898°	<b>Longitude:</b> -119.152753°	
Photographer: Aaron Johnson	Date Captured: 9/19/2014	





Location: Conway Ranch (Main Area)		
Photopoint: 29a	Bearing: N	
<b>Details:</b> Eastern property corner, southern		
<b>Latitude</b> : 38.068903°	<b>Longitude:</b> -119.154834°	
Photographer: Aaron Johnson	Date Captured: 7/8/2014	





Location: Conway Ranch (Main Area)		
Photopoint: 29b	Bearing: E	
<b>Details:</b> Eastern property corner, southern		
<b>Latitude</b> : 38.068903°	<b>Longitude:</b> -119.154834°	
Photographer: Aaron Johnson	<b>Date Captured:</b> 7/8/2014	





Location: Conway Ranch (Main Area)		
Photopoint: 29c	Bearing: W	
<b>Details:</b> Eastern property corner, southern		
<b>Latitude</b> : 38.068903°	<b>Longitude:</b> -119.154834°	
Photographer: Aaron Johnson	Date Captured: 7/8/2014	





Location: Conway Ranch (Main Area)		
Photopoint: 29d	Bearing: S	
<b>Details:</b> Eastern property corner, southern		
<b>Latitude</b> : 38.068903°	<b>Longitude:</b> -119.154834°	
Photographer: Aaron Johnson	Date Captured: 7/8/2014	

#### **Conway & Mattly Ranches Conservation Easement**

Stewardship Program





Location: Conway Ranch (Main Area)	
Photopoint: 30a	Bearing: W
<b>Details:</b> NE property corner	
<b>Latitude</b> : 38.072504°	<b>Longitude:</b> -119.154762°
Photographer: Aaron Johnson	Date Captured: 6/2/2014





<b>Location:</b> Conway Ranch (Main Area)	
Photopoint: 30b	Bearing: S
<b>Details:</b> NE property corner	
<b>Latitude</b> : 38.072504°	<b>Longitude:</b> -119.154762°
Photographer: Aaron Johnson	Date Captured: 6/2/2014





<b>Location:</b> Conway Ranch (Main Area)	
Photopoint: 30c	Bearing: SW
<b>Details:</b> NE property corner	
<b>Latitude</b> : 38.072504°	<b>Longitude:</b> -119.154762°
Photographer: Aaron Johnson	Date Captured: 6/2/2014

#### **Conway & Mattly Ranches Conservation Easement**

Stewardship Program





Location: Conway Ranch (Main Area)		
Photopoint: 31a	Bearing: S	
<b>Details:</b> Northern buried irrigation pipe control structure		
<b>Latitude</b> : 38.072438°	<b>Longitude:</b> -119.158213°	
Photographer: Aaron Johnson	Date Captured: 7/8/2014	





Location: Conway Ranch (Main Area)		
Photopoint: 31b	Bearing: NE	
<b>Details:</b> Northern buried irrigation pipe outlet		
<b>Latitude</b> : 38.072438°	<b>Longitude:</b> -119.158213°	
Photographer: Aaron Johnson	Date Captured: 7/8/2014	





Location: Conway Ranch (Main Area)		
Photopoint: 32a	Bearing: E	
<b>Details:</b> Northern property boundary at PLSS section corner		
<b>Latitude</b> : 38.072517°	<b>Longitude:</b> -119.159221°	
Photographer: Aaron Johnson	Date Captured: 9/19/2014	





Location: Conway Ranch (Main Area)		
Photopoint: 32b	Bearing: W	
<b>Details:</b> Northern property boundary at PLSS section corner		
<b>Latitude</b> : 38.072517°	<b>Longitude:</b> -119.159221°	
Photographer: Aaron Johnson	Date Captured: 9/19/2014	





Location: Conway Ranch (Main Area)		
Photopoint: 32c	Bearing: S	
<b>Details:</b> Northern property boundary at PLSS section corner		
<b>Latitude</b> : 38.072517°	<b>Longitude:</b> -119.159221°	
Photographer: Aaron Johnson	Date Captured: 9/19/2014	

#### **Conway & Mattly Ranches Conservation Easement**

Stewardship Program





Location: Conway Ranch (Main Area)		
Photopoint: 33a	Bearing: N	
<b>Details:</b> Sedimentation basin north of Conway Ranch Road		
<b>Latitude</b> : 38.072022°	<b>Longitude:</b> -119.161412°	
Photographer: Aaron Johnson	Date Captured: 6/2/2014	





Location: Conway Ranch (Main Area)		
Photopoint: 33b	Bearing: S	
<b>Details:</b> Outlet of sedimentation basin passing under Conway Ranch Road		
<b>Latitude</b> : 38.072022°	<b>Longitude:</b> -119.161412°	
Photographer: Aaron Johnson	Date Captured: 6/2/2014	





Location: Conway Ranch (Main Area)		
Photopoint: 34a	Bearing: S	
<b>Details:</b> Access road leading to historic buildings and sheep bedding grounds		
<b>Latitude</b> : 38.0716°	<b>Longitude:</b> -119.160741°	
Photographer: Aaron Johnson	Date Captured: 6/2/2014	





Location: Conway Ranch (Main Area)		
Photopoint: 34b	Bearing: N	
<b>Details:</b> Cleared area along access road to historic buildings		
Latitude: 38.0716°	<b>Longitude:</b> -119.160741°	
Photographer: Aaron Johnson	<b>Date Captured:</b> 6/2/2014	

#### **Conway & Mattly Ranches Conservation Easement**

Stewardship Program





Location: Conway Ranch (Main Area)		
Photopoint: 34b	Bearing: NE	
<b>Details:</b> Old pipe and culvert on access road to historic buildings		
<b>Latitude</b> : 38.0716°	<b>Longitude:</b> -119.160741°	
Photographer: Aaron Johnson	Date Captured: 6/2/2014	





Location: Conway Ranch (Main Area)		
Photopoint: 35a	Bearing: S	
<b>Details:</b> Outlet from northern buried irrigation pipe		
<b>Latitude</b> : 38.071531°	<b>Longitude:</b> -119.161439°	
Photographer: Aaron Johnson	Date Captured: 7/8/2014	





Location: Conway Ranch (Main Area)		
Photopoint: 35b	Bearing: NA	
<b>Details:</b> Control structure for northern buried irrigation pipe		
<b>Latitude</b> : 38.071531°	<b>Longitude:</b> -119.161439°	
Photographer: Aaron Johnson	Date Captured: 7/8/2014	

#### **Conway & Mattly Ranches Conservation Easement**

Stewardship Program





Location: Conway Ranch (Main Area)		
Photopoint: 36a	Bearing: S	
<b>Details:</b> Historic building, ruins, and shepherds trailer		
<b>Latitude</b> : 38.070356°	<b>Longitude:</b> -119.160399°	
Photographer: Aaron Johnson	Date Captured: 9/19/2014	

#### **Conway & Mattly Ranches Conservation Easement**

Stewardship Program





Location: Conway Ranch (Main Area)		
Photopoint: 36b	Bearing: E	
<b>Details:</b> Old corral and loading chute, ruins, and sheep bedding grounds		
<b>Latitude</b> : 38.070356°	<b>Longitude:</b> -119.160399°	
Photographer: Aaron Johnson	<b>Date Captured:</b> 9/19/2014	





Location: Conway Ranch (Main Area)		
Photopoint: 36c	Bearing: NE	
<b>Details:</b> Old corral and loading chute, ruins, and sheep bedding grounds		
<b>Latitude</b> : 38.070356°	<b>Longitude:</b> -119.160399°	
Photographer: Aaron Johnson	Date Captured: 9/19/2014	





Location: Conway Ranch (Main Area)		
Photopoint: 36d	Bearing: W	
<b>Details:</b> Fenced area west of historic building and sheep bedding grounds		
<b>Latitude</b> : 38.070356°	<b>Longitude:</b> -119.160399°	
Photographer: Aaron Johnson	<b>Date Captured:</b> 9/19/2014	





Location: Conway Ranch (Main Area)		
Photopoint: 36e	Bearing: N	
<b>Details:</b> Fenced area west of historic building and sheep bedding grounds		
<b>Latitude</b> : 38.070356°	<b>Longitude:</b> -119.160399°	
Photographer: Aaron Johnson	Date Captured: 9/19/2014	





<b>Location:</b> Conway Ranch (Main Area)	
Photopoint: 37a	Bearing: E
<b>Details:</b> Eastern spring	
<b>Latitude</b> : 38.070156°	<b>Longitude:</b> -119.163354°
Photographer: Aaron Johnson	Date Captured: 9/19/2014





Location: Conway Ranch (Main Area)	
<b>Photopoint:</b> 37b	Bearing: S
<b>Details:</b> Eastern spring	
<b>Latitude</b> : 38.070156°	<b>Longitude:</b> -119.163354°
Photographer: Aaron Johnson	Date Captured: 9/19/2014





Location: Conway Ranch (Main Area)		
Photopoint: 37c	Bearing: S	
<b>Details:</b> Eastern spring with old exclosure fencing		
<b>Latitude</b> : 38.070156°	<b>Longitude:</b> -119.163354°	
Photographer: Aaron Johnson	Date Captured: 9/19/2014	





Location: Conway Ranch (Main Area)		
Photopoint: 37d	Bearing: N	
<b>Details:</b> Erosion (downcutting) in spring channel below springs		
<b>Latitude</b> : 38.070156°	<b>Longitude:</b> -119.163354°	
Photographer: Aaron Johnson	Date Captured: 9/19/2014	





<b>Location:</b> Conway Ranch (Main Area)	
Photopoint: 38a	Bearing: NW
<b>Details:</b> Western spring	
<b>Latitude</b> : 38.069748°	<b>Longitude:</b> -119.16383°
Photographer: Aaron Johnson	Date Captured: 9/19/2014





<b>Location:</b> Conway Ranch (Main Area)	
Photopoint: 38b	Bearing: E
<b>Details:</b> Western spring	
<b>Latitude</b> : 38.069748°	<b>Longitude:</b> -119.16383°
Photographer: Aaron Johnson	Date Captured: 9/19/2014





Location: Conway Ranch (Main Area)		
Photopoint: 38c	Bearing: S	
<b>Details:</b> View across fence crossing the main meadow on Conway Ranch from below western spring		
<b>Latitude</b> : 38.069748°	<b>Longitude:</b> -119.16383°	
Photographer: Aaron Johnson	<b>Date Captured:</b> 9/19/2014	

#### **Conway & Mattly Ranches Conservation Easement**

Stewardship Program





Location: Conway Ranch (Main Area)		
Photopoint: 39	Bearing: SW	
<b>Details:</b> Old highway as it crosses the property near the NW corner		
<b>Latitude</b> : 38.072495°	<b>Longitude:</b> -119.167827°	
Photographer: Aaron Johnson	Date Captured: 6/20/2014	





<b>Location:</b> Conway Ranch (Main Area)	
Photopoint: 40a	Bearing: S
<b>Details:</b> NW property corner	
<b>Latitude</b> : 38.072485°	<b>Longitude:</b> -119.168278°
Photographer: Aaron Johnson	Date Captured: 6/20/2014





<b>Location:</b> Conway Ranch (Main Area)	
Photopoint: 40b	Bearing: E
<b>Details:</b> NW property corner	
<b>Latitude</b> : 38.072485°	<b>Longitude:</b> -119.168278°
Photographer: Aaron Johnson	Date Captured: 6/20/2014





<b>Location:</b> Conway Ranch (Main Area)	
Photopoint: 40c	Bearing: SE
<b>Details:</b> NW property corner	
<b>Latitude</b> : 38.072485°	<b>Longitude:</b> -119.168278°
Photographer: Aaron Johnson	Date Captured: 6/20/2014





Location: Conway Ranch (Main Area)		
Photopoint: 41a	Bearing: E	
<b>Details:</b> Conway Ranch Road enters property at western boundary		
<b>Latitude</b> : 38.07004°	<b>Longitude:</b> -119.16833°	
Photographer: Aaron Johnson	Date Captured: 9/19/2014	





Location: Conway Ranch (Main Area)		
Photopoint: 41b	Bearing: N	
<b>Details:</b> Conway Ranch Road enters property at western boundary		
<b>Latitude</b> : 38.07004°	<b>Longitude:</b> -119.16833°	
Photographer: Aaron Johnson	Date Captured: 9/19/2014	





Location: Conway Ranch (Main Area)		
Photopoint: 41c	Bearing: S	
<b>Details:</b> Conway Ranch Road enters property at western boundary		
<b>Latitude</b> : 38.07004°	<b>Longitude:</b> -119.16833°	
Photographer: Aaron Johnson	<b>Date Captured:</b> 9/19/2014	





Location: Conway Ranch (Main Area)		
Photopoint: 42	Bearing: W	
<b>Details:</b> Virginia Creek diversion enters property at western boundary		
<b>Latitude</b> : 38.068332°	<b>Longitude:</b> -119.168364°	
Photographer: Aaron Johnson	Date Captured: 6/2/2014	





Location: Conway Ranch (Main Area)		
Photopoint: 43a	Bearing: W	
<b>Details:</b> Sedimentation pond on the Virginia Creek diversion, recently excavated		
<b>Latitude</b> : 38.068585°	<b>Longitude:</b> -119.168137°	
Photographer: Aaron Johnson	Date Captured: 6/2/2014	





Location: Conway Ranch (Main Area)		
Photopoint: 43b	Bearing: S	
<b>Details:</b> Water diversion structures from sedimentation pond, irrigation pipe to BLM land in foreground, surface irrigation of meadow by wooden box behind		
<b>Latitude</b> : 38.068585°	<b>Longitude:</b> -119.168137°	
Photographer: Aaron Johnson	Date Captured: 6/2/2014	

#### **Conway & Mattly Ranches Conservation Easement**

Stewardship Program





Location: Conway Ranch (Main Area)		
Photopoint: 43c	Bearing: S	
<b>Details:</b> Surface irrigation of meadow below (south of) sedimentation basin		
<b>Latitude</b> : 38.068585°	<b>Longitude:</b> -119.168137°	
Photographer: Aaron Johnson	Date Captured: 6/2/2014	





Location: Conway Ranch (Main Area)		
Photopoint: 44a	Bearing: N	
<b>Details:</b> Power line, highway fence, and old ranch road at western property boundary		
<b>Latitude</b> : 38.064893°	<b>Longitude:</b> -119.168417°	
Photographer: Aaron Johnson	Date Captured: 5/21/2014	

#### **Conway & Mattly Ranches Conservation Easement**

Stewardship Program





Location: Conway Ranch (Main Area)		
Photopoint: 44b	Bearing: S	
<b>Details:</b> Power line, highway fence, and old ranch road at western property boundary		
<b>Latitude</b> : 38.064893°	<b>Longitude:</b> -119.168417°	
Photographer: Aaron Johnson	Date Captured: 5/21/2014	





Location: Conway Ranch (Main Area)		
Photopoint: 45a	Bearing: S	
<b>Details:</b> Highway 395 crossing the property		
<b>Latitude</b> : 38.064534°	<b>Longitude:</b> -119.168421°	
Photographer: Aaron Johnson	Date Captured: 5/21/2014	





Location: Conway Ranch (Main Area)		
Photopoint: 45b	Bearing: N	
<b>Details:</b> Highway 395 crossing the property		
<b>Latitude</b> : 38.064534°	<b>Longitude:</b> -119.168421°	
Photographer: Aaron Johnson	Date Captured: 5/21/2014	





Location: Conway Ranch (Main Area)		
Photopoint: 45c	Bearing: E	
<b>Details:</b> Gate in highway fence with meadow shown behind		
<b>Latitude</b> : 38.064534°	<b>Longitude:</b> -119.168421°	
Photographer: Aaron Johnson	Date Captured: 5/21/2014	





Location: Conway Ranch (Main Area)		
Photopoint: 46a	Bearing: S	
<b>Details:</b> Old 395 enters property at western boundary		
<b>Latitude</b> : 38.062175°	<b>Longitude:</b> -119.168513°	
Photographer: Aaron Johnson	Date Captured: 5/21/2014	





Location: Conway Ranch (Main Area)		
Photopoint: 46b	Bearing: N	
<b>Details:</b> Old 395 enters property at western boundary		
<b>Latitude</b> : 38.062175°	<b>Longitude:</b> -119.168513°	
Photographer: Aaron Johnson	Date Captured: 5/21/2014	





Location: Conway Ranch (Main Area)		
Photopoint: 46b	Bearing: N	
<b>Details:</b> Location where old highway 395 joins main 395 (off property)		
<b>Latitude</b> : 38.062175°	<b>Longitude:</b> -119.168513°	
Photographer: Aaron Johnson	Date Captured: 5/21/2014	

#### **Conway & Mattly Ranches Conservation Easement**

Stewardship Program





Location: Conway Ranch (Main Area)		
Photopoint: 47a	Bearing: N	
<b>Details:</b> Old 395 road bed located west of highway 395		
<b>Latitude</b> : 38.060404°	<b>Longitude:</b> -119.167831°	
Photographer: Aaron Johnson	Date Captured: 5/21/2014	

#### **Conway & Mattly Ranches Conservation Easement**

Stewardship Program





Location: Conway Ranch (Main Area)		
Photopoint: 47b	Bearing: NE	
<b>Details:</b> Highway underpass and highway fencing		
<b>Latitude</b> : 38.060404°	<b>Longitude:</b> -119.167831°	
Photographer: Aaron Johnson	Date Captured: 5/21/2014	





Location: Conway Ranch (Main Area)		
Photopoint: 47c	Bearing: S	
<b>Details:</b> Highway fencing along old 395		
<b>Latitude</b> : 38.060404°	<b>Longitude:</b> -119.167831°	
Photographer: Aaron Johnson	Date Captured: 5/21/2014	





Location: Conway Ranch (Main Area)		
Photopoint: 48a	Bearing: S	
<b>Details:</b> Two track road at western property boundary		
<b>Latitude</b> : 38.06033°	<b>Longitude:</b> -119.168558°	
Photographer: Aaron Johnson	Date Captured: 5/21/2014	





Location: Conway Ranch (Main Area)		
Photopoint: 48b	Bearing: N	
<b>Details:</b> Old Conway ditch in foreground, view over meadows behind		
<b>Latitude</b> : 38.06033°	<b>Longitude:</b> -119.168558°	
Photographer: Aaron Johnson	Date Captured: 5/21/2014	





Location: Conway Ranch (Main Area)		
Photopoint: 48c	Bearing: E	
<b>Details:</b> Old Conway ditch in foreground, view over meadows behind		
<b>Latitude</b> : 38.06033°	<b>Longitude:</b> -119.168558°	
Photographer: Aaron Johnson	Date Captured: 5/21/2014	





Location: Conway Ranch (Main Area)		
Photopoint: 48d	Bearing: SE	
<b>Details:</b> Old Conway ditch in foreground, view over property		
<b>Latitude</b> : 38.06033°	<b>Longitude:</b> -119.168558°	
Photographer: Aaron Johnson	Date Captured: 5/21/2014	





Location: Conway Ranch (Main Area)	
Photopoint: 49	Bearing: E
<b>Details:</b> Old water diversion structure on Conway ditch. From this point water in the ditch would travel directly downhill and through a small culvert under 395	
<b>Latitude</b> : 38.059542°	<b>Longitude:</b> -119.168329°
Photographer: Aaron Johnson	Date Captured: 5/21/2014





Location: Conway Ranch (Main Area)		
Photopoint: 50a	Bearing: NE	
<b>Details:</b> View of southern portion of meadow on Conway ranch with seasonal ponding areas		
<b>Latitude</b> : 38.060143°	<b>Longitude:</b> -119.168329°	
Photographer: Aaron Johnson	<b>Date Captured:</b> 6/12/2014	





Location: Conway Ranch (Main Area)		
Photopoint: 50a	Bearing: N	
<b>Details:</b> View of southern portion of meadow on Conway ranch with seasonal ponding areas		
<b>Latitude</b> : 38.060143°	<b>Longitude:</b> -119.168329°	
Photographer: Aaron Johnson	Date Captured: 6/12/2014	





Location: Conway Ranch (Main Area)		
Photopoint: 51	Bearing: W	
<b>Details:</b> Location used for sheep crossing Wilson Creek		
<b>Latitude</b> : 38.058705°	<b>Longitude:</b> -119.160492°	
Photographer: Aaron Johnson	Date Captured: 6/12/2014	





Location: Conway Ranch (Main Area)	
Photopoint: 52a	Bearing: S
<b>Details:</b> Beaver dam on Wilson Creek	
<b>Latitude</b> : 38.058914°	<b>Longitude:</b> -119.160195°
Photographer: Aaron Johnson	Date Captured: 6/12/2014





Location: Conway Ranch (Main Area)		
Photopoint: 52b	Bearing: N	
<b>Details:</b> Beaver dam on Wilson Creek (same dam shown)		
<b>Latitude</b> : 38.058914°	<b>Longitude:</b> -119.160195°	
Photographer: Aaron Johnson	Date Captured: 6/12/2014	





Location: Conway Ranch (Main Area)		
Photopoint: 53a	Bearing: NW	
<b>Details:</b> Location where water from Aquaculture Area returns to Wilson Creek		
<b>Latitude</b> : 38.059222°	<b>Longitude:</b> -119.160215°	
Photographer: Aaron Johnson	Date Captured: 6/12/2014	





Location: Conway Ranch (Main Area)		
Photopoint: 53b	Bearing: W	
<b>Details:</b> Location where water from Aquaculture Area returns to Wilson Creek		
<b>Latitude</b> : 38.059222°	<b>Longitude:</b> -119.160215°	
Photographer: Aaron Johnson	Date Captured: 6/12/2014	

#### **Conway & Mattly Ranches Conservation Easement**

Stewardship Program





Location: Conway Ranch (Main Area)		
Photopoint: 53c	Bearing: N	
<b>Details:</b> Location where water from Aquaculture Area returns to Wilson Creek		
<b>Latitude</b> : 38.059222°	<b>Longitude:</b> -119.160215°	
Photographer: Aaron Johnson	Date Captured: 6/12/2014	





Location: Conway Ranch (Main Area)	
Photopoint: 54a	Bearing: S
<b>Details:</b> Wilson Creek and beaver dam	
<b>Latitude</b> : 38.05965°	<b>Longitude:</b> -119.159785°
Photographer: Aaron Johnson	Date Captured: 6/12/2014





Location: Conway Ranch (Main Area)	
Photopoint: 54b	Bearing: S
<b>Details:</b> Wilson Creek and beaver dam	
<b>Latitude</b> : 38.05965°	<b>Longitude:</b> -119.159785°
Photographer: Aaron Johnson	Date Captured: 6/12/2014

#### **Conway & Mattly Ranches Conservation Easement**

Stewardship Program





<b>Location:</b> Conway Ranch (Main Area)	
Photopoint: 55a	Bearing: NE
<b>Details:</b> Wilson Creek and beaver dam	
<b>Latitude</b> : 38.059974°	<b>Longitude:</b> -119.159682°
Photographer: Aaron Johnson	Date Captured: 6/12/2014

#### **Conway & Mattly Ranches Conservation Easement**

Stewardship Program





Location: Conway Ranch (Main Area)	
Photopoint: 55b	Bearing: W
<b>Details:</b> Wilson Creek	
<b>Latitude</b> : 38.059974°	<b>Longitude:</b> -119.159682°
Photographer: Aaron Johnson	Date Captured: 6/12/2014





<b>Location:</b> Conway Ranch (Main Area)	
Photopoint: 56a	Bearing: S
<b>Details:</b> Wilson Creek	
<b>Latitude</b> : 38.060479°	<b>Longitude:</b> -119.158992°
Photographer: Aaron Johnson	Date Captured: 6/12/2014





Location: Conway Ranch (Main Area)	
Photopoint: 56b	Bearing: E
<b>Details:</b> Wilson Creek and beaver dam	
<b>Latitude</b> : 38.060479°	<b>Longitude:</b> -119.158992°
Photographer: Aaron Johnson	Date Captured: 6/12/2014





Location: Conway Ranch (Main Area)		
Photopoint: 57a	Bearing: N	
<b>Details:</b> Fence crossing the large meadow on Conway Ranch		
<b>Latitude</b> : 38.062176°	<b>Longitude:</b> -119.158704°	
Photographer: Aaron Johnson	Date Captured: 6/12/2014	





Location: Conway Ranch (Main Area)		
Photopoint: 57b	Bearing: N	
<b>Details:</b> Fence crossing the large meadow on Conway Ranch		
<b>Latitude</b> : 38.062176°	<b>Longitude:</b> -119.158704°	
Photographer: Aaron Johnson	Date Captured: 6/12/2014	





Location: Conway Ranch (Main Area)		
Photopoint: 57c	Bearing: S	
<b>Details:</b> Fence continues across area flooded by beaver dam on Wilson Creek		
<b>Latitude</b> : 38.062176°	<b>Longitude:</b> -119.158704°	
Photographer: Aaron Johnson	Date Captured: 6/12/2014	





Location: Conway Ranch (Main Area)		
Photopoint: 58a	Bearing: S	
<b>Details:</b> Large active beaver dam on Wilson Creek		
<b>Latitude</b> : 38.062137°	<b>Longitude:</b> -119.158363°	
Photographer: Aaron Johnson	Date Captured: 6/12/2014	





Location: Conway Ranch (Main Area)		
Photopoint: 58b	Bearing: SW	
<b>Details:</b> Large active beaver dam on Wilson Creek		
<b>Latitude</b> : 38.062137°	<b>Longitude:</b> -119.158363°	
Photographer: Aaron Johnson	Date Captured: 6/12/2014	





Location: Conway Ranch (Main Area)		
Photopoint: 58c	Bearing: N	
<b>Details:</b> Large active beaver dam on Wilson Creek		
<b>Latitude</b> : 38.062137° <b>Longitude:</b> -119.158363°		
Photographer: Aaron Johnson	Date Captured: 6/12/2014	





Location: Conway Ranch (Main Area)		
Photopoint: 59a	Bearing: N	
<b>Details:</b> Active beaver dam on Wilson Creek		
<b>Latitude</b> : 38.062543°	<b>Longitude:</b> -119.157649°	
Photographer: Aaron Johnson	Date Captured: 6/12/2014	





Location: Conway Ranch (Main Area)		
Photopoint: 59b	Bearing: E	
<b>Details:</b> Wilson Creek channel below active beaver dam		
<b>Latitude</b> : 38.062543° <b>Longitude:</b> -119.157649°		
Photographer: Aaron Johnson	Date Captured: 6/12/2014	

Stewardship Program





Location: Conway Ranch (Main Area)		
Photopoint: 59c	Bearing: E	
<b>Details:</b> Beaver dam on Wilson Creek slightly downstream near old fence		
<b>Latitude</b> : 38.062543°	<b>Longitude:</b> -119.157649°	
Photographer: Aaron Johnson	Date Captured: 6/12/2014	

Stewardship Program





Location: Conway Ranch (Main Area)	
Photopoint: 60a	Bearing: NE
<b>Details:</b> Wilson Creek with beaver dam	
<b>Latitude</b> : 38.062206°	<b>Longitude:</b> -119.156344°
Photographer: Aaron Johnson	Date Captured: 6/12/2014





Location: Conway Ranch (Main Area)	
Photopoint: 60b	Bearing: E
<b>Details:</b> Wilson Creek channel	
<b>Latitude</b> : 38.062206°	<b>Longitude:</b> -119.156344°
Photographer: Aaron Johnson	Date Captured: 6/12/2014





Location: Conway Ranch (Main Area)		
Photopoint: 61a	Bearing: NE	
<b>Details:</b> Wilson Creek where ditch returning from the bowl wetlands and Aquaculture Area returns		
<b>Latitude</b> : 38.062035°	<b>Longitude:</b> -119.155169°	
Photographer: Aaron Johnson	<b>Date Captured:</b> 6/12/2014	

Stewardship Program





Location: Conway Ranch (Main Area)		
Photopoint: 61b	Bearing: W	
<b>Details:</b> Wilson Creek where ditch returning from the bowl wetlands and Aquaculture Area returns		
<b>Latitude</b> : 38.062035°	<b>Longitude:</b> -119.155169°	
Photographer: Aaron Johnson	Date Captured: 6/12/2014	





Location: Conway Ranch (Main Area)		
Photopoint: 61c	Bearing: W	
<b>Details:</b> Wilson Creek where ditch returning from the bowl wetlands and Aquaculture Area returns		
<b>Latitude</b> : 38.062035°	<b>Longitude:</b> -119.155169°	
Photographer: Aaron Johnson	Date Captured: 6/12/2014	

Stewardship Program





Location: Conway Ranch (Main Area)		
Photopoint: 61d	Bearing: S	
<b>Details:</b> Ditch returning water from the bowl wetlands to Wilson Creek		
<b>Latitude</b> : 38.062035°	<b>Longitude:</b> -119.155169°	
Photographer: Aaron Johnson	<b>Date Captured:</b> 6/12/2014	





Location: Conway Ranch (Main Area)		
Photopoint: 62	Bearing: S	
<b>Details:</b> Ditches returning water from the bowl wetlands to Wilson Creek		
<b>Latitude</b> : 38.060453°	<b>Longitude:</b> -119.15519°	
Photographer: Aaron Johnson	Date Captured: 6/12/2014	

Stewardship Program





Location: Conway Ranch (Main Area)		
Photopoint: 63a	Bearing: N	
<b>Details:</b> Northern end of the primary bowl irrigation ditch		
<b>Latitude</b> : 38.05982°	<b>Longitude:</b> -119.154622°	
Photographer: Aaron Johnson	Date Captured: 6/12/2014	





Location: Conway Ranch (Main Area)		
Photopoint: 63b	Bearing: S	
<b>Details:</b> Northern end of the primary bowl irrigation ditch		
<b>Latitude</b> : 38.05982°	<b>Longitude:</b> -119.154622°	
Photographer: Aaron Johnson	Date Captured: 6/12/2014	





Location: Mattly Ranch		
Photopoint: 1a	Bearing: W	
<b>Details:</b> Mill Creek Powerhouse Rd at eastern boundary.		
<b>Latitude</b> : 38.046118°	<b>Longitude:</b> -119.168513°	
Photographer: Aaron Johnson	Date Captured: 5/17/2014	





Location: Mattly Ranch		
Photopoint: 1b	Bearing: SW	
<b>Details:</b> Mill Creek Powerhouse Rd at eastern boundary. Powerlines leading to hydro power plant.		
<b>Latitude</b> : 38.046118°	<b>Longitude:</b> -119.168513°	
Photographer: Aaron Johnson	Date Captured: 5/17/2014	





Location: Mattly Ranch		
Photopoint: 1c	Bearing: N	
<b>Details:</b> Mill Creek Powerhouse Rd at eastern boundary.		
<b>Latitude</b> : 38.046118°	<b>Longitude:</b> -119.168513°	
Photographer: Aaron Johnson	Date Captured: 5/17/2014	





Location: Mattly Ranch		
Photopoint: 1d	Bearing: S	
<b>Details:</b> Mill Creek Powerhouse Rd at eastern boundary.		
<b>Latitude</b> : 38.046118°	<b>Longitude:</b> -119.168513°	
Photographer: Aaron Johnson	Date Captured: 5/17/2014	





Location: Mattly Ranch	
Photopoint: 2a	Bearing: N
<b>Details:</b> View along eastern boundary.	
<b>Latitude</b> : 38.045235°	<b>Longitude:</b> -119.168494°
Photographer: Aaron Johnson	Date Captured: 5/17/2014

Stewardship Program





Location: Mattly Ranch	
Photopoint: 2b	Bearing: S
<b>Details:</b> View along eastern boundary.	
<b>Latitude</b> : 38.045235°	<b>Longitude:</b> -119.168494°
Photographer: Aaron Johnson	Date Captured: 5/17/2014

Stewardship Program





Location: Mattly Ranch		
Photopoint: 3	Bearing: SW	
<b>Details:</b> Access road to diversion structure at Mill Creek return ditch at eastern property boundary.		
<b>Latitude</b> : 38.044757°	<b>Longitude:</b> -119.168481°	
Photographer: Aaron Johnson	Date Captured: 5/17/2014	





Location: Mattly Ranch		
Photopoint: 4	Bearing: W	
<b>Details:</b> Wilson Creek at eastern property boundary.		
<b>Latitude</b> : 38.044576°	<b>Longitude:</b> -119.168477°	
Photographer: Aaron Johnson	Date Captured: 5/17/2014	

Stewardship Program





Location: Mattly Ranch		
Photopoint: 5	Bearing: N	
<b>Details:</b> Mill Creek return ditch at eastern property boundary.		
<b>Latitude</b> : 38.04402°	<b>Longitude:</b> -119.168464°	
Photographer: Aaron Johnson	Date Captured: 5/17/2014	





Location: Mattly Ranch	
Photopoint: 6a	Bearing: N
<b>Details:</b> SE property corner.	
<b>Latitude</b> : 38.043521°	<b>Longitude:</b> -119.168453°
Photographer: Aaron Johnson	Date Captured: 5/17/2014





Location: Mattly Ranch		
Photopoint: 6b	Bearing: N	
<b>Details:</b> SE property corner, road entering property.		
<b>Latitude</b> : 38.043521°	<b>Longitude:</b> -119.168453°	
Photographer: Aaron Johnson	Date Captured: 5/17/2014	





Location: Mattly Ranch	
Photopoint: 6c	Bearing: NW
<b>Details:</b> SE property corner.	
<b>Latitude</b> : 38.043521°	<b>Longitude:</b> -119.168453°
Photographer: Aaron Johnson	Date Captured: 5/17/2014

Stewardship Program





Location: Mattly Ranch	
Photopoint: 6d	Bearing: W
<b>Details:</b> SE property corner.	
<b>Latitude</b> : 38.043521°	<b>Longitude:</b> -119.168453°
Photographer: Aaron Johnson	Date Captured: 5/17/2014





Location: Mattly Ranch		
Photopoint: 7	Bearing: N	
<b>Details:</b> Road enters property at southern boundary.		
<b>Latitude</b> : 38.043521°	<b>Longitude:</b> -119.168453°	
Photographer: Aaron Johnson	Date Captured: 5/17/2014	





Location: Mattly Ranch		
Photopoint: 8a	Bearing: E	
<b>Details:</b> View along southern property boundary. Powerline.		
<b>Latitude</b> : 38.043527°	<b>Longitude:</b> -119.169908°	
Photographer: Aaron Johnson	Date Captured: 5/17/2014	





Location: Mattly Ranch		
Photopoint: 8b	Bearing: W	
<b>Details:</b> View along southern property boundary.		
<b>Latitude</b> : 38.043527°	<b>Longitude:</b> -119.169908°	
Photographer: Aaron Johnson	Date Captured: 5/17/2014	





Location: Mattly Ranch		
Photopoint: 8c	Bearing: NW	
<b>Details:</b> View along southern property boundary. Meadow.		
<b>Latitude</b> : 38.043527°	<b>Longitude:</b> -119.169908°	
Photographer: Aaron Johnson	Date Captured: 5/17/2014	





Location: Mattly Ranch		
Photopoint: 9a	Bearing: W	
<b>Details:</b> View along southern property boundary.		
<b>Latitude</b> : 38.043532°	<b>Longitude:</b> -119.171057°	
Photographer: Aaron Johnson	Date Captured: 5/17/2014	





Location: Mattly Ranch		
Photopoint: 9b	Bearing: E	
<b>Details:</b> View along southern property boundary.		
<b>Latitude</b> : 38.043532°	<b>Longitude:</b> -119.171057°	
Photographer: Aaron Johnson	Date Captured: 5/17/2014	





Location: Mattly Ranch		
Photopoint: 9c	Bearing: N	
<b>Details:</b> View along southern property boundary. Powerline.		
<b>Latitude</b> : 38.043532°	<b>Longitude:</b> -119.171057°	
Photographer: Aaron Johnson	Date Captured: 5/17/2014	





Location: Mattly Ranch		
Photopoint: 10a	Bearing: N	
<b>Details:</b> Road at southern property boundary.		
<b>Latitude</b> : 38.043533°	<b>Longitude:</b> -119.171448°	
Photographer: Aaron Johnson	Date Captured: 5/17/2014	

#### **Conway & Mattly Ranches Conservation Easement**

Stewardship Program





Location: Mattly Ranch		
Photopoint: 10b	Bearing: E	
<b>Details:</b> Road at southern property boundary.		
<b>Latitude</b> : 38.043533°	<b>Longitude:</b> -119.171448°	
Photographer: Aaron Johnson	Date Captured: 5/17/2014	





Location: Mattly Ranch		
Photopoint: 10c	Bearing: W	
<b>Details:</b> Road at southern property boundary.		
<b>Latitude</b> : 38.043533° <b>Longitude:</b> -119.171448°		
Photographer: Aaron Johnson	Date Captured: 5/17/2014	





Location: Mattly Ranch		
Photopoint: 10d	Bearing: SW	
<b>Details:</b> Road at southern property boundary. Hydro plant located off of property.		
<b>Latitude</b> : 38.043533°	<b>Longitude:</b> -119.171448°	
Photographer: Aaron Johnson	Date Captured: 5/17/2014	





Location: Mattly Ranch		
Photopoint: 11a	Bearing: NE	
<b>Details:</b> Tailrace/ Wilson Creek at southern property boundary.		
<b>Latitude</b> : 38.043534°	<b>Longitude:</b> -119.171706°	
Photographer: Aaron Johnson	<b>Date Captured:</b> 5/17/2014	





Location: Mattly Ranch		
Photopoint: 11b	Bearing: SW	
<b>Details:</b> Tailrace/ Wilson Creek at southern property boundary.		
<b>Latitude</b> : 38.043534°	<b>Longitude:</b> -119.171706°	
Photographer: Aaron Johnson	<b>Date Captured:</b> 5/17/2014	





Location: Mattly Ranch		
Photopoint: 12a	Bearing: NE	
<b>Details:</b> Mill Creek Powerhouse Rd at southern property boundary.		
<b>Latitude</b> : 38.043536°	<b>Longitude:</b> -119.17224°	
Photographer: Aaron Johnson	Date Captured: 5/17/2014	





Location: Mattly Ranch		
Photopoint: 12b	Bearing: E	
<b>Details:</b> Mill Creek Powerhouse Rd at southern property boundary.		
<b>Latitude</b> : 38.043536°	<b>Longitude:</b> -119.17224°	
Photographer: Aaron Johnson	<b>Date Captured:</b> 5/17/2014	





Location: Mattly Ranch		
Photopoint: 12c	Bearing: W	
<b>Details:</b> Mill Creek Powerhouse Rd at southern property boundary.		
<b>Latitude</b> : 38.043536°	<b>Longitude:</b> -119.17224°	
Photographer: Aaron Johnson	Date Captured: 5/17/2014	

#### **Conway & Mattly Ranches Conservation Easement**

Stewardship Program





Location: Mattly Ranch		
Photopoint: 12d	Bearing: SW	
<b>Details:</b> Mill Creek Powerhouse Rd at southern property boundary. View of upper ditch and Cemetery Road (off property).		
<b>Latitude</b> : 38.043536°	<b>Longitude:</b> -119.17224°	
Photographer: Aaron Johnson	Date Captured: 5/17/2014	





Location: Mattly Ranch		
Photopoint: 13a	Bearing: W	
<b>Details:</b> View of pond located near southern end of property.		
<b>Latitude</b> : 38.043546°	<b>Longitude:</b> -119.173351°	
Photographer: Aaron Johnson	Date Captured: 5/17/2014	





Location: Mattly Ranch		
Photopoint: 13b	Bearing: NW	
<b>Details:</b> Pond located near southern end of property.		
<b>Latitude</b> : 38.043546°	<b>Longitude:</b> -119.173351°	
Photographer: Aaron Johnson	Date Captured: 5/17/2014	





Location: Mattly Ranch		
Photopoint: 13c	Bearing: N	
<b>Details:</b> 50-gallon drum of Valvoline lubricant (empty) located in pond.		
<b>Latitude</b> : 38.043546°	<b>Longitude:</b> -119.173351°	
Photographer: Aaron Johnson	Date Captured: 5/17/2014	





Location: Mattly Ranch	
Photopoint: 13d	Bearing: N
<b>Details:</b> Pipes located in pond.	
<b>Latitude</b> : 38.043546°	<b>Longitude:</b> -119.173351°
Photographer: Aaron Johnson	Date Captured: 5/17/2014





Location: Mattly Ranch		
Photopoint: 14a	Bearing: N	
<b>Details:</b> Cemetery Rd at southern boundary.		
<b>Latitude</b> : 38.0436°	<b>Longitude:</b> -119.175961°	
Photographer: Aaron Johnson	Date Captured: 5/17/2014	





Location: Mattly Ranch		
Photopoint: 14b	Bearing: E	
<b>Details:</b> Cemetery Rd at southern boundary.		
Latitude: 38.0436°	<b>Longitude:</b> -119.175961°	
Photographer: Aaron Johnson	Date Captured: 5/17/2014	





Location: Mattly Ranch		
Photopoint: 14c	Bearing: W	
<b>Details:</b> Cemetery Rd at southern boundary.		
<b>Latitude</b> : 38.0436°	<b>Longitude:</b> -119.175961°	
Photographer: Aaron Johnson	Date Captured: 5/17/2014	





Location: Mattly Ranch		
Photopoint: 15	Bearing: W	
<b>Details:</b> Western powerline at southern boundary		
<b>Latitude</b> : 38.04361°	<b>Longitude:</b> -119.176467°	
Photographer: Aaron Johnson	<b>Date Captured:</b> 5/17/2014	





Location: Mattly Ranch	
Photopoint: 16a	Bearing: E
<b>Details:</b> SW property corner.	
<b>Latitude</b> : 38.043626°	<b>Longitude:</b> -119.177592°
Photographer: Aaron Johnson	Date Captured: 5/17/2014





Location: Mattly Ranch	
Photopoint: 16b	Bearing: N
<b>Details:</b> SW property corner.	
<b>Latitude</b> : 38.043626°	<b>Longitude:</b> -119.177592°
Photographer: Aaron Johnson	Date Captured: 5/17/2014





Location: Mattly Ranch		
Photopoint: 16c	Bearing: NE	
<b>Details:</b> SW property corner. View over property.		
<b>Latitude</b> : 38.043626°	<b>Longitude:</b> -119.177592°	
Photographer: Aaron Johnson	<b>Date Captured:</b> 5/17/2014	





Location: Mattly Ranch		
Photopoint: 17a	Bearing: NW	
<b>Details:</b> Pile of dirt along western property boundary.		
<b>Latitude</b> : 38.045067°	<b>Longitude:</b> -119.177619°	
Photographer: Aaron Johnson	Date Captured: 5/17/2014	





Location: Mattly Ranch		
<b>Photopoint:</b> 17b	Bearing: NW	
<b>Details:</b> Pile of dirt along western property boundary. View over property.		
<b>Latitude</b> : 38.045067°	<b>Longitude:</b> -119.177619°	
Photographer: Aaron Johnson	Date Captured: 5/17/2014	





Location: Mattly Ranch	
Photopoint: 18a	Bearing: S
<b>Details:</b> NW property corner.	
<b>Latitude</b> : 38.05081°	<b>Longitude:</b> -119.177724°
Photographer: Aaron Johnson	Date Captured: 5/17/2014

#### **Conway & Mattly Ranches Conservation Easement**

Stewardship Program





Location: Mattly Ranch	
Photopoint: 18b	Bearing: E
<b>Details:</b> NW property corner.	
<b>Latitude</b> : 38.05081°	<b>Longitude:</b> -119.177724°
Photographer: Aaron Johnson	Date Captured: 5/17/2014





Location: Mattly Ranch		
Photopoint: 18c	Bearing: SE	
<b>Details:</b> NW property corner. View over property.		
<b>Latitude</b> : 38.05081°	<b>Longitude:</b> -119.177724°	
Photographer: Aaron Johnson	Date Captured: 5/17/2014	





Location: Mattly Ranch		
Photopoint: 19	Bearing: S	
<b>Details:</b> Western powerline at property boundary.		
<b>Latitude</b> : 38.050806°	<b>Longitude:</b> -119.176681°	
Photographer: Aaron Johnson	Date Captured: 5/17/2014	





Location: Mattly Ranch		
Photopoint: 20a	Bearing: S	
<b>Details:</b> Cemetery Rd and ditch at northern boundary.		
<b>Latitude</b> : 38.050804°	<b>Longitude:</b> -119.17627°	
Photographer: Aaron Johnson	Date Captured: 5/17/2014	





Location: Mattly Ranch		
Photopoint: 20b	Bearing: W	
<b>Details:</b> Cemetery Rd and ditch at northern boundary.		
<b>Latitude</b> : 38.050804°	<b>Longitude:</b> -119.17627°	
Photographer: Aaron Johnson	Date Captured: 5/17/2014	

#### **Conway & Mattly Ranches Conservation Easement**

Stewardship Program





Location: Mattly Ranch		
Photopoint: 20c	Bearing: E	
<b>Details:</b> Cemetery Rd and ditch at northern boundary.		
<b>Latitude</b> : 38.050804°	<b>Longitude:</b> -119.17627°	
Photographer: Aaron Johnson	Date Captured: 5/17/2014	





Location: Mattly Ranch		
Photopoint: 21a	Bearing: E	
<b>Details:</b> Lower Mattly ditch at northern property boundary.		
<b>Latitude</b> : 38.050783°	<b>Longitude:</b> -119.17144°	
Photographer: Aaron Johnson	Date Captured: 5/17/2014	

#### **Conway & Mattly Ranches Conservation Easement**

Stewardship Program





Location: Mattly Ranch		
Photopoint: 21b	Bearing: W	
<b>Details:</b> Lower Mattly ditch at northern property boundary.		
<b>Latitude</b> : 38.050783°	<b>Longitude:</b> -119.17144°	
Photographer: Aaron Johnson	Date Captured: 5/17/2014	





Location: Mattly Ranch		
Photopoint: 21c	Bearing: E	
<b>Details:</b> Lower Mattly ditch at northern property boundary.		
<b>Latitude</b> : 38.050783°	<b>Longitude:</b> -119.17144°	
Photographer: Aaron Johnson	Date Captured: 5/17/2014	





Location: Mattly Ranch	
Photopoint: 22a	Bearing: S
<b>Details:</b> NE property corner.	
<b>Latitude</b> : 38.05077°	<b>Longitude:</b> -119.168619°
Photographer: Aaron Johnson	Date Captured: 5/17/2014

#### **Conway & Mattly Ranches Conservation Easement**

Stewardship Program





Location: Mattly Ranch	
Photopoint: 22b	Bearing: W
<b>Details:</b> NE property corner.	
<b>Latitude</b> : 38.05077°	<b>Longitude:</b> -119.168619°
Photographer: Aaron Johnson	Date Captured: 5/17/2014





Location: Mattly Ranch		
Photopoint: 22c	Bearing: SW	
<b>Details:</b> NE property corner. View over property.		
<b>Latitude</b> : 38.05077°	<b>Longitude:</b> -119.168619°	
Photographer: Aaron Johnson	Date Captured: 5/17/2014	





Location: Mattly Ranch		
Photopoint: 23a	Bearing: SW	
<b>Details:</b> Road enters property along eastern boundary at powerline.		
<b>Latitude</b> : 38.050122°	<b>Longitude:</b> -119.168604°	
Photographer: Aaron Johnson	Date Captured: 5/17/2014	





Location: Mattly Ranch		
Photopoint: 23b	Bearing: S	
<b>Details:</b> Road enters property along eastern boundary at powerline.		
<b>Latitude</b> : 38.050122°	<b>Longitude:</b> -119.168604°	
Photographer: Aaron Johnson	Date Captured: 5/17/2014	





Location: Mattly Ranch		
Photopoint: 23c	Bearing: N	
<b>Details:</b> Road enters property along eastern boundary at powerline.		
<b>Latitude</b> : 38.050122°	<b>Longitude:</b> -119.168604°	
Photographer: Aaron Johnson	Date Captured: 5/17/2014	





Location: Mattly Ranch		
Photopoint: 24a	Bearing: SW	
<b>Details:</b> Road enters property along eastern boundary at powerline.		
<b>Latitude</b> : 38.049323°	<b>Longitude:</b> -119.168586°	
Photographer: Aaron Johnson	Date Captured: 5/17/2014	





Location: Mattly Ranch		
Photopoint: 24b	Bearing: SW	
<b>Details:</b> Meadows near eastern property boundary.		
<b>Latitude</b> : 38.049323°	<b>Longitude:</b> -119.168586°	
Photographer: Aaron Johnson	Date Captured: 5/17/2014	





Location: Mattly Ranch		
Photopoint: 25a	Bearing: S	
<b>Details:</b> Powerline and ditch at eastern property boundary.		
<b>Latitude</b> : 38.04843°	<b>Longitude:</b> -119.168566°	
Photographer: Aaron Johnson	Date Captured: 5/17/2014	





Location: Mattly Ranch		
Photopoint: 25b	Bearing: N	
<b>Details:</b> Powerline and ditch at eastern property boundary.		
<b>Latitude</b> : 38.04843°	<b>Longitude:</b> -119.168566°	
Photographer: Aaron Johnson	Date Captured: 5/17/2014	





Location: Mattly Ranch		
Photopoint: 25c	Bearing: NW	
<b>Details:</b> Ditch at eastern property boundary.		
<b>Latitude</b> : 38.04843°	<b>Longitude:</b> -119.168566°	
Photographer: Aaron Johnson	Date Captured: 5/17/2014	





Location: Mattly Ranch		
Photopoint: 26a	Bearing: N	
<b>Details:</b> Eastern property boundary near powerline road.		
<b>Latitude</b> : 38.047526°	<b>Longitude:</b> -119.168545°	
Photographer: Aaron Johnson	Date Captured: 5/17/2014	





Location: Mattly Ranch		
Photopoint: 26b	Bearing: S	
<b>Details:</b> Eastern property boundary near powerline road.		
<b>Latitude</b> : 38.047526°	<b>Longitude:</b> -119.168545°	
Photographer: Aaron Johnson	<b>Date Captured:</b> 5/17/2014	





Location: Mattly Ranch		
Photopoint: 27a	Bearing: NW	
<b>Details:</b> Lower Mattly ditch at eastern property boundary.		
<b>Latitude</b> : 38.046755°	<b>Longitude:</b> -119.168527°	
Photographer: Aaron Johnson	Date Captured: 5/17/2014	





Location: Mattly Ranch		
Photopoint: 27b	Bearing: SE	
<b>Details:</b> Lower Mattly ditch at eastern property boundary.		
<b>Latitude</b> : 38.046755°	<b>Longitude:</b> -119.168527°	
Photographer: Aaron Johnson	Date Captured: 5/17/2014	





<b>Location:</b> Mattly Ranch		
Photopoint: 28	Bearing: W	
<b>Details:</b> Road to old ruins of dairy and sheep use area at eastern property boundary.		
<b>Latitude</b> : 38.046217°	<b>Longitude:</b> -119.168515°	
Photographer: Aaron Johnson	Date Captured: 5/17/2014	





Location: Mattly Ranch		
Photopoint: 29a	Bearing: E	
<b>Details:</b> Diversion structure on Wilson Creek at the junction with the Mill Creek return ditch.		
<b>Latitude</b> : 38.044459°	<b>Longitude:</b> -119.168781°	
Photographer: Aaron Johnson	Date Captured: 5/17/2014	





Location: Mattly Ranch	
Photopoint: 29b	Bearing: NE
<b>Details:</b> Wilson Creek at the junction with the Mill Creek return ditch.	
<b>Latitude</b> : 38.044459°	<b>Longitude:</b> -119.168781°
Photographer: Aaron Johnson	Date Captured: 5/17/2014





Location: Mattly Ranch		
Photopoint: 29c	Bearing: NW	
<b>Details:</b> Wilson Creek at the junction with the Mill Creek return ditch.		
<b>Latitude</b> : 38.044459°	<b>Longitude:</b> -119.168781°	
Photographer: Aaron Johnson	Date Captured: 5/17/2014	

#### **Conway & Mattly Ranches Conservation Easement**

Stewardship Program





Location: Mattly Ranch	
Photopoint: 29d	Bearing: S
<b>Details:</b> Mill Creek return ditch from diversion structure.	
<b>Latitude</b> : 38.044459°	<b>Longitude:</b> -119.168781°
Photographer: Aaron Johnson	Date Captured: 5/17/2014





Location: Mattly Ranch		
Photopoint: 30	Bearing: E	
<b>Details:</b> End of cement tailrace on Wilson Creek.		
<b>Latitude</b> : 38.043687°	<b>Longitude:</b> -119.17156°	
Photographer: Aaron Johnson	Date Captured: 5/17/2014	





Location: Mattly Ranch		
Photopoint: 31	Bearing: SE	
<b>Details:</b> Upper Mattly ditch near northern property line where it enters a gully and drains into meadows.		
<b>Latitude</b> : 38.043682°	<b>Longitude:</b> -119.175928°	
Photographer: Aaron Johnson	Date Captured: 5/17/2014	

#### **Conway & Mattly Ranches Conservation Easement**

Stewardship Program





Location: Mattly Ranch	
Photopoint: 32a	Bearing: S
<b>Details:</b> Diversion structure on lower Mattly ditch.	
<b>Latitude</b> : 38.049896°	<b>Longitude:</b> -119.172476°
Photographer: Aaron Johnson	<b>Date Captured:</b> 5/17/2014

#### **Conway & Mattly Ranches Conservation Easement**

Stewardship Program





Location: Mattly Ranch		
Photopoint: 32b	Bearing: E	
<b>Details:</b> Example of an irrigation turnout gate on lower Mattly ditch.		
<b>Latitude</b> : 38.049896°	<b>Longitude:</b> -119.172476°	
Photographer: Aaron Johnson	Date Captured: 5/17/2014	





Location: Mattly Ranch	
Photopoint: 33a	Bearing: S
<b>Details:</b> Lower Mattly ditch.	
<b>Latitude</b> : 38.048609°	<b>Longitude:</b> -119.172844°
Photographer: Aaron Johnson	Date Captured: 5/21/2014





Location: Mattly Ranch	
Photopoint: 33b	Bearing: N
<b>Details:</b> Lower Mattly ditch.	
<b>Latitude</b> : 38.048609°	<b>Longitude:</b> -119.172844°
Photographer: Aaron Johnson	Date Captured: 5/21/2014





Location: Mattly Ranch		
Photopoint: 33c	Bearing: SE	
<b>Details:</b> Meadow from lower Mattly ditch.		
<b>Latitude</b> : 38.048609°	<b>Longitude:</b> -119.172844°	
Photographer: Aaron Johnson	Date Captured: 5/21/2014	





Location: Mattly Ranch		
Photopoint: 34a	Bearing: N	
<b>Details:</b> Western edge of meadow near lower Mattly ditch.		
<b>Latitude</b> : 38.047367°	<b>Longitude:</b> -119.173572°	
Photographer: Aaron Johnson	Date Captured: 5/17/2014	





Location: Mattly Ranch		
Photopoint: 34b	Bearing: E	
<b>Details:</b> Western edge of meadow near lower Mattly ditch.		
<b>Latitude</b> : 38.047367°	<b>Longitude:</b> -119.173572°	
Photographer: Aaron Johnson	Date Captured: 5/17/2014	





Location: Mattly Ranch		
Photopoint: 34c	Bearing: SE	
<b>Details:</b> Western edge of meadow near lower Mattly ditch.		
<b>Latitude</b> : 38.047367°	<b>Longitude:</b> -119.173572°	
Photographer: Aaron Johnson	Date Captured: 5/17/2014	





Location: Mattly Ranch		
Photopoint: 34d	Bearing: S	
<b>Details:</b> Western edge of meadow near lower Mattly ditch.		
<b>Latitude</b> : 38.047367°	<b>Longitude:</b> -119.173572°	
Photographer: Aaron Johnson	Date Captured: 5/17/2014	





Location: Mattly Ranch	
Photopoint: 35a	Bearing: S
<b>Details:</b> Lower Mattly ditch.	·
<b>Latitude</b> : 38.046451°	<b>Longitude:</b> -119.173428°
Photographer: Aaron Johnson	Date Captured: 5/17/2014





Location: Mattly Ranch	
Photopoint: 35b	Bearing: SE
<b>Details:</b> Lower Mattly ditch.	
<b>Latitude</b> : 38.046451°	<b>Longitude:</b> -119.173428°
Photographer: Aaron Johnson	Date Captured: 5/17/2014





Location: Mattly Ranch	
Photopoint: 35c	Bearing: N
<b>Details:</b> Lower Mattly ditch.	
<b>Latitude</b> : 38.046451°	<b>Longitude:</b> -119.173428°
Photographer: Aaron Johnson	Date Captured: 5/17/2014





Location: Mattly Ranch	
Photopoint: 36a	Bearing: W
<b>Details:</b> Lower Mattly ditch.	
<b>Latitude</b> : 38.045649°	<b>Longitude:</b> -119.172084°
Photographer: Aaron Johnson	Date Captured: 5/17/2014





Location: Mattly Ranch	
Photopoint: 36b	Bearing: NE
<b>Details:</b> Lower Mattly ditch.	
<b>Latitude</b> : 38.045649°	<b>Longitude:</b> -119.172084°
Photographer: Aaron Johnson	Date Captured: 5/17/2014





Location: Mattly Ranch		
Photopoint: 37a	Bearing: N	
<b>Details:</b> Lower Mattly ditch near ruins of old dairy.		
<b>Latitude</b> : 38.046808°	<b>Longitude:</b> -119.170284°	
Photographer: Aaron Johnson	Date Captured: 5/17/2014	

#### **Conway & Mattly Ranches Conservation Easement**

Stewardship Program





Location: Mattly Ranch		
<b>Photopoint:</b> 37b	Bearing: SW	
<b>Details:</b> Lower Mattly ditch near ruins of old dairy.		
<b>Latitude</b> : 38.046808°	<b>Longitude:</b> -119.170284°	
Photographer: Aaron Johnson	Date Captured: 5/17/2014	





Location: Mattly Ranch		
Photopoint: 38a	Bearing: N	
<b>Details:</b> Ruins of old dairy and current sheep use area.		
<b>Latitude</b> : 38.046357°	<b>Longitude:</b> -119.169402°	
Photographer: Aaron Johnson	<b>Date Captured:</b> 5/17/2014	





Location: Mattly Ranch		
Photopoint: 38b	Bearing: E	
<b>Details:</b> Vehicle pull out and sheep use area near ruins of old dairy.		
<b>Latitude</b> : 38.046357°	<b>Longitude:</b> -119.169402°	
Photographer: Aaron Johnson	Date Captured: 5/17/2014	

#### **Conway & Mattly Ranches Conservation Easement**

Stewardship Program





Location: Mattly Ranch		
Photopoint: 39	Bearing: W	
<b>Details:</b> Vehicle parking area and turn around used to access the diversion structures on Wilson Creek and the Mill Creek return ditch. Located north of Wilson Creek.		
<b>Latitude</b> : 38.044579°	<b>Longitude:</b> -119.168782°	
Photographer: Aaron Johnson	<b>Date Captured:</b> 5/17/2014	





Location: Mattly Ranch		
Photopoint: 40a	Bearing: S	
<b>Details:</b> Road intersection on upper Mill Creek Powerhouse Road (south of Wilson Creek) leading off of property.		
<b>Latitude</b> : 38.04413°	<b>Longitude:</b> -119.169488°	
Photographer: Aaron Johnson	Date Captured: 5/17/2014	





Location: Mattly Ranch		
Photopoint: 40b	Bearing: E	
<b>Details:</b> Road intersection on upper Mill Creek Powerhouse Road (south of Wilson Creek).		
<b>Latitude</b> : 38.04413°	<b>Longitude:</b> -119.169488°	
Photographer: Aaron Johnson	Date Captured: 5/17/2014	





Location: Mattly Ranch		
Photopoint: 40c	Bearing: W	
<b>Details:</b> Road intersection on upper Mill Creek Powerhouse Road (south of Wilson Creek).		
<b>Latitude</b> : 38.04413°	<b>Longitude:</b> -119.169488°	
Photographer: Aaron Johnson	Date Captured: 5/17/2014	

#### **Conway & Mattly Ranches Conservation Easement**

Stewardship Program





Location: Mattly Ranch		
Photopoint: 41a	Bearing: SW	
<b>Details:</b> Service road intersection (overgrown) on upper Mill Creek Powerhouse Road (south of Wilson Creek).		
<b>Latitude</b> : 38.044109°	<b>Longitude:</b> -119.170065°	
Photographer: Aaron Johnson	Date Captured: 5/17/2014	





Location: Mattly Ranch		
Photopoint: 41b	Bearing: W	
<b>Details:</b> Service road intersection on upper Mill Creek Powerhouse Road (south of Wilson Creek).		
<b>Latitude</b> : 38.044109°	<b>Longitude:</b> -119.170065°	
Photographer: Aaron Johnson	Date Captured: 5/17/2014	





Location: Mattly Ranch		
Photopoint: 41c	Bearing: E	
<b>Details:</b> Service road intersection on upper Mill Creek Powerhouse Road (south of Wilson Creek).		
<b>Latitude</b> : 38.044109°	<b>Longitude:</b> -119.170065°	
Photographer: Aaron Johnson	Date Captured: 5/17/2014	





Location: Mattly Ranch		
Photopoint: 42a	Bearing: S	
<b>Details:</b> Main Mill Creek Powerhouse Road leading to hydro power plant.		
<b>Latitude</b> : 38.045724°	<b>Longitude:</b> -119.170936°	
Photographer: Aaron Johnson	Date Captured: 5/17/2014	





Location: Mattly Ranch		
Photopoint: 42b	Bearing: NE	
<b>Details:</b> Main Mill Creek Powerhouse Road.		
<b>Latitude</b> : 38.045724°	<b>Longitude:</b> -119.170936°	
Photographer: Aaron Johnson	Date Captured: 5/17/2014	

#### **Conway & Mattly Ranches Conservation Easement**

Stewardship Program





Location: Mattly Ranch		
Photopoint: 42c	Bearing: SE	
<b>Details:</b> Main Mill Creek Powerhouse Road.		
<b>Latitude</b> : 38.045724°	<b>Longitude:</b> -119.170936°	
Photographer: Aaron Johnson	Date Captured: 5/17/2014	





Location: Mattly Ranch		
Photopoint: 42d	Bearing: SW	
<b>Details:</b> Main Mill Creek Powerhouse Road. View over meadows and property.		
<b>Latitude</b> : 38.045724°	<b>Longitude:</b> -119.170936°	
Photographer: Aaron Johnson	Date Captured: 5/17/2014	





Location: Mattly Ranch		
Photopoint: 42e	Bearing: W	
<b>Details:</b> Main Mill Creek Powerhouse Road. View over meadows and property.		
<b>Latitude</b> : 38.045724°	<b>Longitude:</b> -119.170936°	
Photographer: Aaron Johnson	Date Captured: 5/17/2014	





Location: Mattly Ranch		
Photopoint: 42f	Bearing: W	
<b>Details:</b> Main Mill Creek Powerhouse Road. View over meadows and property.		
<b>Latitude</b> : 38.045724°	<b>Longitude:</b> -119.170936°	
Photographer: Aaron Johnson	Date Captured: 5/17/2014	





Location: Mattly Ranch		
Photopoint: 42g	Bearing: NW	
<b>Details:</b> Main Mill Creek Powerhouse Road. View over meadows and property.		
<b>Latitude</b> : 38.045724°	<b>Longitude:</b> -119.170936°	
Photographer: Aaron Johnson	Date Captured: 5/17/2014	





Location: Mattly Ranch	
Photopoint: 42h	Bearing: N
<b>Details:</b> Main Mill Creek Powerhouse Road. View over meadows and property.	
<b>Latitude</b> : 38.045724°	<b>Longitude:</b> -119.170936°
Photographer: Aaron Johnson	Date Captured: 5/17/2014





Location: Mattly Ranch		
Photopoint: 43a	Bearing: S	
<b>Details:</b> Cemetery Road on western portion of property.		
<b>Latitude</b> : 38.047507°	<b>Longitude:</b> -119.176402°	
Photographer: Aaron Johnson	Date Captured: 5/17/2014	





Location: Mattly Ranch		
Photopoint: 43b	Bearing: S	
<b>Details:</b> Cemetery Road on western portion of property.		
<b>Latitude</b> : 38.047507°	<b>Longitude:</b> -119.176402°	
Photographer: Aaron Johnson	Date Captured: 5/17/2014	





Location: Mattly Ranch		
Photopoint: 43c	Bearing: SE	
<b>Details:</b> Cemetery Road on western portion of property. View over property.		
<b>Latitude</b> : 38.047507°	<b>Longitude:</b> -119.176402°	
Photographer: Aaron Johnson	Date Captured: 5/17/2014	





Location: Mattly Ranch		
Photopoint: 43d	Bearing: E	
<b>Details:</b> Cemetery Road on western portion of property. View over property.		
<b>Latitude</b> : 38.047507°	<b>Longitude:</b> -119.176402°	
Photographer: Aaron Johnson	Date Captured: 5/17/2014	





Location: Mattly Ranch		
Photopoint: 43e	Bearing: NE	
<b>Details:</b> Cemetery Road on western portion of property. View over property.		
<b>Latitude</b> : 38.047507°	<b>Longitude:</b> -119.176402°	
Photographer: Aaron Johnson	Date Captured: 5/17/2014	





Location: Aquaculture Area (on Conway Ranch)		
Photopoint: 1	Bearing: N	
<b>Details:</b> Gate on primary access road at southern boundary of Aquaculture Area		
<b>Latitude</b> : 38.054353°	<b>Longitude:</b> -119.158085°	
Photographer: Aaron Johnson	Date Captured: 9/19/2014	






Location: Aquaculture Area		
Photopoint: 2a	Bearing: E	
<b>Details:</b> SW corner of Aquaculture Area		
<b>Latitude</b> : 38.054353°	<b>Longitude:</b> -119.159614 °	
Photographer: Aaron Johnson	Date Captured: 9/19/2014	





Location: Aquaculture Area		
Photopoint: 2b	Bearing: N	
<b>Details:</b> SW corner of Aquaculture Area		
<b>Latitude</b> : 38.054353°	<b>Longitude:</b> -119.159614 °	
Photographer: Aaron Johnson	Date Captured: 9/19/2014	





Location: Aquaculture Area		
Photopoint: 3	Bearing: W	
<b>Details:</b> Gate at western boundary of Aquaculture Area leading to the bowl diversion point.		
<b>Latitude</b> : 38.05715°	<b>Longitude:</b> -119.159535°	
Photographer: Aaron Johnson	Date Captured: 9/19/2014	





Location: Aquaculture Area		
Photopoint: 4a	Bearing: S	
<b>Details:</b> Western boundary of Aquaculture Area		
<b>Latitude</b> : 38.057999°	<b>Longitude:</b> -119.159511°	
Photographer: Aaron Johnson	Date Captured: 9/19/2014	





Location: Aquaculture Area		
Photopoint: 4b	Bearing: N	
<b>Details:</b> Western boundary of Aquaculture Area		
<b>Latitude</b> : 38.057999°	<b>Longitude:</b> -119.159511°	
Photographer: Aaron Johnson	Date Captured: 9/19/2014	





Location: Aquaculture Area		
Photopoint: 4c	Bearing: E	
<b>Details:</b> Western boundary of Aquaculture Area		
<b>Latitude</b> : 38.057999°	<b>Longitude:</b> -119.159511°	
Photographer: Aaron Johnson	Date Captured: 9/19/2014	





Location: Aquaculture Area		
Photopoint: 4d	Bearing: W	
<b>Details:</b> Western boundary of Aquaculture Area		
<b>Latitude</b> : 38.057999°	<b>Longitude:</b> -119.159511°	
Photographer: Aaron Johnson	Date Captured: 9/19/2014	





Location: Aquaculture Area	
Photopoint: 5a	Bearing: S
<b>Details:</b> NW corner of Aqua Area	
<b>Latitude</b> : 38.059097°	<b>Longitude:</b> -119.15948°
Photographer: Aaron Johnson	Date Captured: 6/12/2014





Location: Aquaculture Area	
Photopoint: 5b	Bearing: E
<b>Details:</b> NW corner of Aqua Area	
<b>Latitude</b> : 38.059097°	<b>Longitude:</b> -119.15948°
Photographer: Aaron Johnson	Date Captured: 6/12/2014





Location: Aquaculture Area		
Photopoint: 6a	Bearing: S	
<b>Details:</b> Ditch draining the middle of the bowl wetlands		
<b>Latitude</b> : 38.059097°	<b>Longitude:</b> -119.15551°	
Photographer: Aaron Johnson	Date Captured: 6/12/2014	





Location: Aquaculture Area		
Photopoint: 6b	Bearing: N	
<b>Details:</b> Ditch draining the middle of the bowl wetlands		
<b>Latitude</b> : 38.059097°	<b>Longitude:</b> -119.15551°	
Photographer: Aaron Johnson	Date Captured: 6/12/2014	

#### **Conway & Mattly Ranches Conservation Easement**

Stewardship Program





Location: Aquaculture Area		
Photopoint: 7a	Bearing: S	
<b>Details:</b> Primary irrigation ditch for the bowl wetlands		
<b>Latitude</b> : 38.059097°	<b>Longitude:</b> -119.154358°	
Photographer: Aaron Johnson	Date Captured: 6/12/2014	





Location: Aquaculture Area		
<b>Photopoint:</b> 7b	Bearing: W	
<b>Details:</b> Bowl wetlands		
<b>Latitude</b> : 38.059097°	<b>Longitude:</b> -119.154358°	
Photographer: Aaron Johnson	Date Captured: 9/19/2014	

#### **Conway & Mattly Ranches Conservation Easement**

Stewardship Program





Location: Aquaculture Area		
Photopoint: 7c	Bearing: N	
<b>Details:</b> Primary irrigation ditch for the bowl wetlands		
<b>Latitude</b> : 38.059097°	<b>Longitude:</b> -119.154358°	
Photographer: Aaron Johnson	Date Captured: 6/12/2014	





Location: Aquaculture Area		
Photopoint: 8a	Bearing: W	
<b>Details:</b> NE-northern corner of Aquaculture Area		
<b>Latitude</b> : 38.059097°	<b>Longitude:</b> -119.153774°	
Photographer: Aaron Johnson	Date Captured: 9/19/2014	





Location: Aquaculture Area		
Photopoint: 8b	Bearing: S	
<b>Details:</b> NE-northern corner of Aquaculture Area		
<b>Latitude</b> : 38.059097°	<b>Longitude:</b> -119.153774°	
Photographer: Aaron Johnson	Date Captured: 9/19/2014	





Location: Aquaculture Area		
Photopoint: 8c	Bearing: SW	
<b>Details:</b> NE-northern corner of Aquaculture Area. View over bowl wetlands		
<b>Latitude</b> : 38.059097°	<b>Longitude:</b> -119.153774°	
Photographer: Aaron Johnson	Date Captured: 9/19/2014	





Location: Aquaculture Area		
Photopoint: 9a	Bearing: N	
<b>Details:</b> NE-interior corner of Aquaculture Area, intersection of access roads		
<b>Latitude</b> : 38.057999°	<b>Longitude:</b> -119.153799°	
Photographer: Aaron Johnson	Date Captured: 9/19/2014	





Location: Aquaculture Area		
Photopoint: 9b	Bearing: E	
<b>Details:</b> NE-interior corner of Aquaculture Area		
<b>Latitude</b> : 38.057999°	<b>Longitude:</b> -119.153799°	
Photographer: Aaron Johnson	Date Captured: 9/19/2014	





Location: Aquaculture Area		
Photopoint: 9c	Bearing: S	
<b>Details:</b> NE-interior corner of Aquaculture Area		
<b>Latitude</b> : 38.057999°	<b>Longitude:</b> -119.153799°	
Photographer: Aaron Johnson	Date Captured: 9/19/2014	





Location: Aquaculture Area		
Photopoint: 10a	Bearing: W	
<b>Details:</b> NE-southern corner of Aquaculture Area		
<b>Latitude</b> : 38.057986°	<b>Longitude:</b> -119.152652°	
Photographer: Aaron Johnson	Date Captured: 6/12/2014	





Location: Aquaculture Area		
Photopoint: 10b	Bearing: S	
<b>Details:</b> NE-southern corner of Aquaculture Area		
<b>Latitude</b> : 38.057986°	<b>Longitude:</b> -119.152652°	
Photographer: Aaron Johnson	Date Captured: 6/12/2014	





Location: Aquaculture Area		
Photopoint: 10c	Bearing: N	
<b>Details:</b> NE-southern corner of Aquaculture Area		
<b>Latitude</b> : 38.057986°	<b>Longitude:</b> -119.152652°	
Photographer: Aaron Johnson	Date Captured: 6/12/2014	





Location: Aquaculture Area	
Photopoint: 11a	Bearing: N
<b>Details:</b> SE corner of Aquaculture Area	
<b>Latitude</b> : 38.054351°	<b>Longitude:</b> -119.152705°
Photographer: Aaron Johnson	Date Captured: 6/12/2014





Location: Aquaculture Area	
Photopoint: 11b	Bearing: W
<b>Details:</b> SE corner of Aquaculture Area	
<b>Latitude</b> : 38.054351°	<b>Longitude:</b> -119.152705°
Photographer: Aaron Johnson	Date Captured: 6/12/2014





Location: Aquaculture Area		
Photopoint: 12a	Bearing: N	
<b>Details:</b> SW corner of building envelope (approximate, not yet surveyed)		
<b>Latitude</b> : 38.056793°	<b>Longitude:</b> -119.159529°	
Photographer: Aaron Johnson	Date Captured: 9/19/2014	





Location: Aquaculture Area		
Photopoint: 12b	Bearing: E	
<b>Details:</b> SW corner of building envelope (approximate, not yet surveyed)		
<b>Latitude</b> : 38.056793°	<b>Longitude:</b> -119.159529°	
Photographer: Aaron Johnson	Date Captured: 9/19/2014	





Location: Aquaculture Area		
Photopoint: 13a	Bearing: N	
<b>Details:</b> SE corner of building envelope (approximate, not yet surveyed)		
<b>Latitude</b> : 38.056789°	<b>Longitude:</b> -119.159181°	
Photographer: Aaron Johnson	Date Captured: 9/19/2014	





Location: Aquaculture Area		
Photopoint: 13b	Bearing: W	
<b>Details:</b> SE corner of building envelope (approximate, not yet surveyed)		
<b>Latitude</b> : 38.056789°	<b>Longitude:</b> -119.159181°	
Photographer: Aaron Johnson	Date Captured: 9/19/2014	

#### **Conway & Mattly Ranches Conservation Easement**

Stewardship Program





Location: Aquaculture Area		
Photopoint: 14a	Bearing: S	
<b>Details:</b> NW corner of building envelope (approximate, not yet surveyed)		
<b>Latitude</b> : 38.05844°	<b>Longitude:</b> -119.159499°	
Photographer: Aaron Johnson	Date Captured: 9/19/2014	





Location: Aquaculture Area		
Photopoint: 14b	Bearing: E	
<b>Details:</b> NW corner of building envelope (approximate, not yet surveyed)		
<b>Latitude</b> : 38.05844°	<b>Longitude:</b> -119.159499°	
Photographer: Aaron Johnson	Date Captured: 9/19/2014	





Location: Aquaculture Area	
Photopoint: 15a	Bearing: W
<b>Details:</b> NE corner of building envelope pond shown in foreground.	(approximate, not yet surveyed). Trophy
<b>Latitude</b> : 38.05843°	<b>Longitude:</b> -119.158572°
Photographer: Aaron Johnson	Date Captured: 9/19/2014





Location: Aquaculture Area	
<b>Photopoint:</b> 15b	Bearing: S
<b>Details:</b> NE corner of building envelope pond and test well shown.	(approximate, not yet surveyed). Trophy
<b>Latitude</b> : 38.05843°	<b>Longitude:</b> -119.158572°
Photographer: Aaron Johnson	Date Captured: 9/19/2014





Location: Aquaculture Area	
Photopoint: 16a	Bearing: S
<b>Details:</b> Eastern middle corner of building envelope (approximate, not yet surveyed). Edge of raceway "D" shown.	
<b>Latitude</b> : 38.057468°	<b>Longitude:</b> -119.159162°
Photographer: Aaron Johnson	Date Captured: 9/19/2014





Location: Aquaculture Area		
Photopoint: 16b	Bearing: N	
<b>Details:</b> Eastern middle corner of building envelope (approximate, not yet surveyed). Edge of raceway "D" shown.		
<b>Latitude</b> : 38.057468°	<b>Longitude:</b> -119.159162°	
Photographer: Aaron Johnson	Date Captured: 9/19/2014	





Location: Aquaculture Area		
Photopoint: 16c	Bearing: W	
<b>Details:</b> Eastern middle corner of building envelope (approximate, not yet surveyed). Area where storage containers were formerly located shown on far side of raceway "D"		
<b>Latitude</b> : 38.057468°	<b>Longitude:</b> -119.159162°	
Photographer: Aaron Johnson	Date Captured: 9/19/2014	





Location: Aquaculture Area		
Photopoint: 17	Bearing: N	
<b>Details:</b> Intersection on main access road after entering the Aquaculture Area		
<b>Latitude</b> : 38.055681°	<b>Longitude:</b> -119.158217°	
Photographer: Aaron Johnson	Date Captured: 9/19/2014	





Location: Aquaculture Area	
Photopoint: 18	Bearing: N
<b>Details:</b> Intersection unimproved road	
<b>Latitude</b> : 38.056649°	<b>Longitude:</b> -119.158696°
Photographer: Aaron Johnson	Date Captured: 9/19/2014





Location: Aquaculture Area	
Photopoint: 19a	Bearing: N
<b>Details:</b> Raceway "D"	·
<b>Latitude</b> : 38.057333°	<b>Longitude:</b> -119.159299°
Photographer: Aaron Johnson	Date Captured: 9/19/2014





Location: Aquaculture Area	
Photopoint: 19b	Bearing: NW
<b>Details:</b> Cement pad and debris	
<b>Latitude</b> : 38.057333°	<b>Longitude:</b> -119.159299°
Photographer: Aaron Johnson	Date Captured: 9/19/2014





Location: Aquaculture Area		
Photopoint: 19c	Bearing: E	
<b>Details:</b> Outlet of the Bowl pipeline and view of raceway "B"		
<b>Latitude</b> : 38.057333°	<b>Longitude:</b> -119.159299°	
Photographer: Aaron Johnson	Date Captured: 9/19/2014	





Location: Aquaculture Area		
Photopoint: 19c	Bearing: W	
<b>Details:</b> Bowl Diversion access road, pipeline, and ditch (right)		
<b>Latitude</b> : 38.057333°	<b>Longitude:</b> -119.159299°	
Photographer: Aaron Johnson	Date Captured: 6/12/2014	





Location: Aquaculture Area		
Photopoint: 20b	Bearing: NW	
<b>Details:</b> Cleared area where storage containers were previously located. Pipe and aquaculture related items also pictured		
<b>Latitude</b> : 38.057476°	<b>Longitude:</b> -119.159419°	
Photographer: Aaron Johnson	Date Captured: 9/19/2014	





Location: Aquaculture Area		
Photopoint: 20a	Bearing: W	
<b>Details:</b> Cleared area where storage containers were previously located		
<b>Latitude</b> : 38.057476°	<b>Longitude:</b> -119.159419°	
Photographer: Aaron Johnson	Date Captured: 9/19/2014	





Location: Aquaculture Area		
Photopoint: 21	Bearing: W	
<b>Details:</b> Cleared area previously used for storage of aquaculture equipment		
<b>Latitude</b> : 38.057938°	<b>Longitude:</b> -119.159233°	
Photographer: Aaron Johnson	Date Captured: 9/19/2014	





Location: Aquaculture Area	
Photopoint: 22a	Bearing: S
<b>Details:</b> Raceway "D"	
<b>Latitude</b> : 38.058056°	<b>Longitude:</b> -119.158844°
Photographer: Aaron Johnson	Date Captured: 9/19/2014





Location: Aquaculture Area	
Photopoint: 22b	Bearing: NE
<b>Details:</b> Power hookup	
<b>Latitude</b> : 38.058056°	<b>Longitude:</b> -119.158844°
Photographer: Aaron Johnson	Date Captured: 9/19/2014





Location: Aquaculture Area	
Photopoint: 23a	Bearing: N
<b>Details:</b> Trophy pond (dry)	
<b>Latitude</b> : 38.058321°	<b>Longitude:</b> -119.159081°
Photographer: Aaron Johnson	Date Captured: 9/19/2014





Location: Aquaculture Area	
Photopoint: 23b	Bearing: E
<b>Details:</b> Trophy pond (dry)	
<b>Latitude</b> : 38.058321°	<b>Longitude:</b> -119.159081°
Photographer: Aaron Johnson	Date Captured: 9/19/2014

#### **Conway & Mattly Ranches Conservation Easement**

Stewardship Program





Location: Aquaculture Area	
Photopoint: 24a	Bearing: S
<b>Details:</b> Trophy pond outlet	1
<b>Latitude</b> : 38.058821°	<b>Longitude:</b> -119.159023°
Photographer: Aaron Johnson	Date Captured: 6/12/2014

#### **Conway & Mattly Ranches Conservation Easement**

Stewardship Program





Location: Aquaculture Area		
Photopoint: 24b	Bearing: W	
<b>Details:</b> Trophy pond outlet into ditch returning to Wilson Creek		
<b>Latitude</b> : 38.058821°	<b>Longitude:</b> -119.159023°	
Photographer: Aaron Johnson	Date Captured: 6/12/2014	





Location: Aquaculture Area		
Photopoint: 25	Bearing: E	
<b>Details:</b> Ditch below Trophy pond at western Aquaculture Area boundary		
<b>Latitude</b> : 38.059001°	<b>Longitude:</b> -119.159483°	
Photographer: Aaron Johnson	Date Captured: 6/12/2014	





Location: Aquaculture Area	
Photopoint: 26	Bearing: E
<b>Details:</b> Raceway "B"	
<b>Latitude</b> : 38.057268°	<b>Longitude:</b> -119.159126°
Photographer: Aaron Johnson	Date Captured: 9/19/2014





Location: Aquaculture Area		
Photopoint: 27a	Bearing: W	
Details: Raceway "B" and adjacent gravel road		
<b>Latitude</b> : 38.056822°	<b>Longitude:</b> -119.15757°	
Photographer: Aaron Johnson	Date Captured: 9/19/2014	





Location: Aquaculture Area	
Photopoint: 27b	Bearing: S
<b>Details:</b> Site of former office trailer	
<b>Latitude</b> : 38.056822°	<b>Longitude:</b> -119.15757°
Photographer: Aaron Johnson	Date Captured: 9/19/2014





Location: Aquaculture Area		
Photopoint: 27c	Bearing: E	
<b>Details:</b> Irrigation pipe stored on the property		
<b>Latitude</b> : 38.056822°	<b>Longitude:</b> -119.15757°	
Photographer: Aaron Johnson	Date Captured: 9/19/2014	





Location: Aquaculture Area		
Photopoint: 27d	Bearing: NE	
<b>Details:</b> Glory pond located east of raceway "B"		
<b>Latitude</b> : 38.056822°	<b>Longitude:</b> -119.15757°	
Photographer: Aaron Johnson	Date Captured: 9/19/2014	

#### **Conway & Mattly Ranches Conservation Easement**

Stewardship Program





Location: Aquaculture Area		
Photopoint: 27e	Bearing: SW	
<b>Details:</b> Outlet of pipeline bringing water from Kids pond to Glory pond east of raceway "C"		
<b>Latitude</b> : 38.056822°	<b>Longitude:</b> -119.15757°	
Photographer: Aaron Johnson	Date Captured: 6/12/2014	





Location: Aquaculture Area		
Photopoint: 28a	Bearing: W	
<b>Details:</b> Glory pond located east of raceway "B"		
<b>Latitude</b> : 38.056856°	<b>Longitude:</b> -119.156813°	
Photographer: Aaron Johnson	Date Captured: 9/19/2014	





Location: Aquaculture Area		
Photopoint: 28b	Bearing: NE	
<b>Details:</b> Ditch irrigating the bowl wetlands below Glory pond		
<b>Latitude</b> : 38.056856°	<b>Longitude:</b> -119.156813°	
Photographer: Aaron Johnson	Date Captured: 9/19/2014	





Location: Aquaculture Area		
Photopoint: 29a	Bearing: E	
<b>Details:</b> Structure allowing water from raceway "C" to be diverted down into the bowl wetlands		
<b>Latitude</b> : 38.057818°	<b>Longitude:</b> -119.154897°	
Photographer: Aaron Johnson	Date Captured: 9/19/2014	





Location: Aquaculture Area		
Photopoint: 29b	Bearing: W	
<b>Details:</b> Structure allowing water from raceway "C" to be diverted down into the bowl wetlands		
<b>Latitude</b> : 38.057818°	<b>Longitude:</b> -119.154897°	
Photographer: Aaron Johnson	Date Captured: 9/19/2014	





Location: Aquaculture Area		
Photopoint: 30	Bearing: S	
<b>Details:</b> Diversion point from ditch below raceway "C" allowing water to be diverted down into the bowl wetlands		
<b>Latitude</b> : 38.057493°	<b>Longitude:</b> -119.154479°	
Photographer: Aaron Johnson	Date Captured: 9/19/2014	





Location: Aquaculture Area		
Photopoint: 31	Bearing: S	
<b>Details:</b> Intersection in access roads and storage of cement blocks		
<b>Latitude</b> : 38.057073°	<b>Longitude:</b> -119.154708°	
Photographer: Aaron Johnson	Date Captured: 9/19/2014	





Location: Aquaculture Area		
Photopoint: 32a	Bearing: S	
Details: Raceway "C" and adjacent access road		
<b>Latitude</b> : 38.055621°	<b>Longitude:</b> -119.15522°	
Photographer: Aaron Johnson	Date Captured: 9/19/2014	





Location: Aquaculture Area	
Photopoint: 32b	Bearing: N
Details: Access road	
<b>Latitude</b> : 38.055621°	<b>Longitude:</b> -119.15522°
Photographer: Aaron Johnson	Date Captured: 9/19/2014





Location: Aquaculture Area	
Photopoint: 33a	Bearing: NE
<b>Details:</b> Float tube pond, northern end	
<b>Latitude</b> : 38.055437°	<b>Longitude:</b> -119.155116°
Photographer: Aaron Johnson	Date Captured: 9/19/2014





Location: Aquaculture Area	
Photopoint: 33b	Bearing: S
<b>Details:</b> Float tube pond, southern end	
<b>Latitude</b> : 38.055437°	<b>Longitude:</b> -119.155116°
Photographer: Aaron Johnson	Date Captured: 9/19/2014





Location: Aquaculture Area	
Photopoint: 34	Bearing: N
<b>Details:</b> Float tube pond	
<b>Latitude</b> : 38.054776°	<b>Longitude:</b> -119.155299°
Photographer: Aaron Johnson	Date Captured: 9/19/2014





Location: Aquaculture Area	
Photopoint: 35	Bearing: E
<b>Details:</b> Outlet of float tube pond	
<b>Latitude</b> : 38.054994°	<b>Longitude:</b> -119.154497°
Photographer: Aaron Johnson	Date Captured: 6/12/2014





Location: Aquaculture Area		
Photopoint: 36a	Bearing: N	
<b>Details:</b> Cleared area between "C" raceway and trophy pond used for access		
<b>Latitude</b> : 38.054388°	<b>Longitude:</b> -119.155662°	
Photographer: Aaron Johnson	Date Captured: 9/19/2014	





Location: Aquaculture Area		
Photopoint: 36b	Bearing: E	
<b>Details:</b> Access road along southern boundary to Subdivision area		
<b>Latitude</b> : 38.054388°	<b>Longitude:</b> -119.155662°	
Photographer: Aaron Johnson	Date Captured: 9/19/2014	





Location: Aquaculture Area		
Photopoint: 36c	Bearing: W	
<b>Details:</b> Bridge over Bell Diversion ditch (and pipe) above raceway "C"		
<b>Latitude</b> : 38.054388°	<b>Longitude:</b> -119.155662°	
Photographer: Aaron Johnson	Date Captured: 9/19/2014	





Location: Aquaculture Area	
Photopoint: 37a	Bearing: N
<b>Details:</b> Raceway "C"	
<b>Latitude</b> : 38.054467°	<b>Longitude:</b> -119.155791°
Photographer: Aaron Johnson	Date Captured: 9/19/2014





Location: Aquaculture Area	
Photopoint: 37b	Bearing: S
<b>Details:</b> Bell Diversion ditch and pipeline entering raceway "C"	
<b>Latitude</b> : 38.054467°	<b>Longitude:</b> -119.155791°
Photographer: Aaron Johnson	Date Captured: 9/19/2014





Location: Aquaculture Area		
Photopoint: 38a	Bearing: N	
<b>Details:</b> Raceway "A" (dry) and adjacent access road		
<b>Latitude</b> : 38.054352°	<b>Longitude:</b> -119.156334°	
Photographer: Aaron Johnson	Date Captured: 9/19/2014	





Location: Aquaculture Area	
Photopoint: 38b	Bearing: E
<b>Details:</b> Bell pipeline control box above raceway "A". Liner shown in photo since removed from property.	
<b>Latitude</b> : 38.054352°	<b>Longitude:</b> -119.156334°
Photographer: Aaron Johnson	Date Captured: 9/19/2014

#### **Conway & Mattly Ranches Conservation Easement**

Stewardship Program





Location: Aquaculture Area	
Photopoint: 38c	Bearing: W
<b>Details:</b> Southern boundary of Aquaculture Area from raceway "A"	
<b>Latitude</b> : 38.054352°	<b>Longitude:</b> -119.156334°
Photographer: Aaron Johnson	Date Captured: 9/19/2014

#### **Conway & Mattly Ranches Conservation Easement**

Stewardship Program





Location: Aquaculture Area	
Photopoint: 39a	Bearing: SE
<b>Details:</b> Raceway "A"	
<b>Latitude</b> : 38.055411°	<b>Longitude:</b> -119.15674°
Photographer: Aaron Johnson	Date Captured: 9/19/2014





Location: Aquaculture Area		
Photopoint: 39b	Bearing: N	
<b>Details:</b> Raceway "A" ends and enters ditch to Kids pond		
<b>Latitude</b> : 38.055411°	<b>Longitude:</b> -119.15674°	
Photographer: Aaron Johnson	Date Captured: 9/19/2014	





Location: Aquaculture Area		
Photopoint: 39c	Bearing: W	
<b>Details:</b> Aquaculture equipment west of raceway "A"		
<b>Latitude</b> : 38.055411°	<b>Longitude:</b> -119.15674°	
Photographer: Aaron Johnson	Date Captured: 9/19/2014	

#### **Conway & Mattly Ranches Conservation Easement**

Stewardship Program





Location: Aquaculture Area		
Photopoint: 40	Bearing: N	
<b>Details:</b> Outhouse (4ft by 4 ft) between raceways "A" and "C"		
<b>Latitude</b> : 38.055197°	<b>Longitude:</b> -119.155911°	
Photographer: Aaron Johnson	Date Captured: 6/12/2014	





Location: Aquaculture Area	
Photopoint: 41	Bearing: N
<b>Details:</b> Location of information kiosk (removed)	
<b>Latitude</b> : 38.056167°	<b>Longitude:</b> -119.157137°
Photographer: Aaron Johnson	Date Captured: 9/19/2014





Location: Aquaculture Area	
Photopoint: 42a	Bearing: N
<b>Details:</b> Kids pond and outlet structure	,
<b>Latitude</b> : 38.056172°	<b>Longitude:</b> -119.157475°
Photographer: Aaron Johnson	Date Captured: 9/19/2014





Location: Aquaculture Area	
Photopoint: 42b	Bearing: N
<b>Details:</b> Kids pond and outlet structure	
<b>Latitude</b> : 38.056172°	<b>Longitude:</b> -119.157475°
Photographer: Aaron Johnson	Date Captured: 9/19/2014





Location: Aquaculture Area		
Photopoint: 42c	Bearing: SW	
<b>Details:</b> Accessible outhouse (7 ft by 7 ft) south of Kids pond		
<b>Latitude</b> : 38.056172°	<b>Longitude:</b> -119.157475°	
Photographer: Aaron Johnson	Date Captured: 9/19/2014	





Location: Conway Ranch Subdivision		
Photopoint: 1a	Bearing: NW	
<b>Details:</b> Easement boundary (road centerline) on Conway Road from Goat Ranch Cutoff		
<b>Latitude</b> : 38.054355°	<b>Longitude:</b> -119.146286°	
Photographer: Aaron Johnson	Date Captured: 9/19/2014	





Location: Conway Ranch Subdivision		
Photopoint: 1b	Bearing: E	
<b>Details:</b> Easement boundary towards SE corner		
<b>Latitude</b> : 38.054355°	<b>Longitude:</b> -119.146286°	
Photographer: Aaron Johnson	Date Captured: 9/19/2014	





Location: Conway Ranch Subdivision		
Photopoint: 1c	Bearing: NE	
<b>Details:</b> Goat Ranch Cutoff road (now blocked) crosses the property to adjacent BLM land		
<b>Latitude</b> : 38.054355°	<b>Longitude:</b> -119.146286°	
Photographer: Aaron Johnson	Date Captured: 9/19/2014	





<b>Location:</b> Conway Ranch Subdivision	
Photopoint: 2a	Bearing: W
<b>Details:</b> SE corner of property	
<b>Latitude</b> : 38.054349°	<b>Longitude:</b> -119.145879°
Photographer: Aaron Johnson	Date Captured: 7/8/2014

#### **Conway & Mattly Ranches Conservation Easement**

Stewardship Program





<b>Location:</b> Conway Ranch Subdivision	
Photopoint: 2b	Bearing: N
<b>Details:</b> SE corner of property	
<b>Latitude</b> : 38.054349°	<b>Longitude:</b> -119.145879°
Photographer: Aaron Johnson	Date Captured: 7/8/2014





<b>Location:</b> Conway Ranch Subdivision	
Photopoint: 2c	Bearing: NW
<b>Details:</b> SE corner of property	
<b>Latitude</b> : 38.054349°	<b>Longitude:</b> -119.145879°
Photographer: Aaron Johnson	Date Captured: 7/8/2014





Location: Conway Ranch Subdivision		
Photopoint: 3	Bearing: SW	
<b>Details:</b> Goat Ranch cutoff road on property		
<b>Latitude</b> : 38.054695°	<b>Longitude:</b> -119.145884°	
Photographer: Aaron Johnson	Date Captured: 7/8/2014	





Location: Conway Ranch Subdivision		
Photopoint: 4a	Bearing: S	
<b>Details:</b> NE corner of Lot 6, view along eastern property boundary. Cleared area		
<b>Latitude</b> : 38.056724°	<b>Longitude:</b> -119.145852°	
Photographer: Aaron Johnson	<b>Date Captured:</b> 9/19/2014	





<b>Location:</b> Conway Ranch Subdivision	
Photopoint: 4b	Bearing: W
<b>Details:</b> NE corner of Lot 6	
<b>Latitude</b> : 38.056724°	<b>Longitude:</b> -119.145852°
Photographer: Aaron Johnson	Date Captured: 9/19/2014





Location: Conway Ranch Subdivision		
Photopoint: 4c	Bearing: W	
<b>Details:</b> NE corner of Lot 6, view over property		
<b>Latitude</b> : 38.056724°	<b>Longitude:</b> -119.145852°	
Photographer: Aaron Johnson	Date Captured: 9/19/2014	





Location: Conway Ranch Subdivision		
Photopoint: 5a	Bearing: E	
<b>Details:</b> NW corner of Lot 6 on Conway Rd		
<b>Latitude</b> : 38.056728°	<b>Longitude:</b> -119.146383°	
Photographer: Aaron Johnson	<b>Date Captured:</b> 9/19/2014	





Location: Conway Ranch Subdivision		
Photopoint: 5b	Bearing: N	
<b>Details:</b> NW corner of Lot 6 on Conway Rd		
<b>Latitude</b> : 38.056728°	<b>Longitude:</b> -119.146383°	
Photographer: Aaron Johnson	<b>Date Captured:</b> 9/19/2014	





<b>Location:</b> Conway Ranch Subdivision	
Photopoint: 6a	Bearing: S
<b>Details:</b> NE corner of Lot 104	
<b>Latitude</b> : 38.056896°	<b>Longitude:</b> -119.146377°
Photographer: Aaron Johnson	Date Captured: 9/19/2014

#### **Conway & Mattly Ranches Conservation Easement**

Stewardship Program





<b>Location:</b> Conway Ranch Subdivision	
Photopoint: 6b	Bearing: W
<b>Details:</b> NE corner of Lot 104	
<b>Latitude</b> : 38.056896°	<b>Longitude:</b> -119.146377°
Photographer: Aaron Johnson	Date Captured: 9/19/2014





<b>Location:</b> Conway Ranch Subdivision	
Photopoint: 7a	Bearing: E
<b>Details:</b> NW corner of Lot 104	
<b>Latitude</b> : 38.056897°	<b>Longitude:</b> -119.146927°
Photographer: Aaron Johnson	Date Captured: 9/19/2014





<b>Location:</b> Conway Ranch Subdivision	
<b>Photopoint:</b> 7b	Bearing: N
<b>Details:</b> NW corner of Lot 104	
<b>Latitude</b> : 38.056897°	<b>Longitude:</b> -119.146927°
Photographer: Aaron Johnson	Date Captured: 9/19/2014





Location: Conway Ranch Subdivision		
Photopoint: 7c	Bearing: N	
<b>Details:</b> NW corner of Lot 104, view over property		
<b>Latitude</b> : 38.056897°	<b>Longitude:</b> -119.146927°	
Photographer: Aaron Johnson	Date Captured: 9/19/2014	





<b>Location:</b> Conway Ranch Subdivision	
Photopoint: 8a	Bearing: S
<b>Details:</b> SW corner of Lot 108	
<b>Latitude</b> : 38.057706°	<b>Longitude:</b> -119.146917°
Photographer: Aaron Johnson	Date Captured: 9/19/2014





<b>Location:</b> Conway Ranch Subdivision	
Photopoint: 8b	Bearing: N
<b>Details:</b> SW corner of Lot 108	
<b>Latitude</b> : 38.057706°	<b>Longitude:</b> -119.146917°
Photographer: Aaron Johnson	Date Captured: 9/19/2014





Location: Conway Ranch Subdivision		
Photopoint: 9a	Bearing: S	
<b>Details:</b> NE corner of property (NE corner of Lot 90)		
<b>Latitude</b> : 38.057995°	<b>Longitude:</b> -119.146988°	
Photographer: Aaron Johnson	Date Captured: 9/19/2014	





Location: Conway Ranch Subdivision		
Photopoint: 9b	Bearing: W	
<b>Details:</b> NE corner of property (NE corner of Lot 90), two track road to Bodie Circle shown		
<b>Latitude</b> : 38.057995°	<b>Longitude:</b> -119.146988°	
Photographer: Aaron Johnson	<b>Date Captured:</b> 9/19/2014	





Location: Conway Ranch Subdivision		
Photopoint: 9c	Bearing: SW	
<b>Details:</b> NE corner of property (NE corner of Lot 90). View over property, two track road to Bodie Circle shown		
<b>Latitude</b> : 38.057995°	<b>Longitude:</b> -119.146988°	
Photographer: Aaron Johnson	Date Captured: 9/19/2014	





Location: Conway Ranch Subdivision	
Photopoint: 10a	Bearing: E
<b>Details:</b> NW corner of Subdivision Area	
<b>Latitude</b> : 38.057999°	<b>Longitude:</b> -119.150427°
Photographer: Aaron Johnson	Date Captured: 9/19/2014





Location: Conway Ranch Subdivision		
Photopoint: 10b	Bearing: S	
<b>Details:</b> NW corner of Subdivision Area		
<b>Latitude</b> : 38.057999°	<b>Longitude:</b> -119.150427°	
Photographer: Aaron Johnson	Date Captured: 9/19/2014	





Location: Conway Ranch Subdivision		
Photopoint: 11a	Bearing: E	
<b>Details:</b> Gate on western boundary of subdivision leading to Aquaculture Area from Wilson Creek Road		
<b>Latitude</b> : 38.05477°	<b>Longitude:</b> -119.150461°	
Photographer: Aaron Johnson	Date Captured: 6/12/2014	





Location: Conway Ranch Subdivision		
Photopoint: 11b	Bearing: N	
<b>Details:</b> Gate on western boundary of subdivision leading to Aquaculture Area from Wilson Creek Road		
<b>Latitude</b> : 38.05477°	<b>Longitude:</b> -119.150461°	
Photographer: Aaron Johnson	Date Captured: 9/19/2014	





Location: Conway Ranch Subdivision		
Photopoint: 11c	Bearing: S	
<b>Details:</b> Gate on western boundary of subdivision leading to Aquaculture Area from Wilson Creek Road		
<b>Latitude</b> : 38.05477°	<b>Longitude:</b> -119.150461°	
Photographer: Aaron Johnson	Date Captured: 9/19/2014	





Location: Conway Ranch Subdivision		
Photopoint: 12a	Bearing: N	
<b>Details:</b> SW corner of Subdivision Area		
<b>Latitude</b> : 38.054351°	<b>Longitude:</b> -119.150467°	
Photographer: Aaron Johnson	Date Captured: 9/19/2014	





Location: Conway Ranch Subdivision		
Photopoint: 12b	Bearing: E	
<b>Details:</b> SW corner of Subdivision Area		
<b>Latitude</b> : 38.054351°	<b>Longitude:</b> -119.150467°	
Photographer: Aaron Johnson	Date Captured: 9/19/2014	





Location: Conway Ranch Subdivision		
Photopoint: 12c	Bearing: NE	
<b>Details:</b> SW corner of Subdivision Area		
<b>Latitude</b> : 38.054351°	<b>Longitude:</b> -119.150467°	
Photographer: Aaron Johnson	Date Captured: 9/19/2014	





<b>Location:</b> Conway Ranch Subdivision	
Photopoint: 13a	Bearing: W
<b>Details:</b> SE corner of Lot 25	
<b>Latitude</b> : 38.054351°	<b>Longitude:</b> -119.150108°
Photographer: Aaron Johnson	Date Captured: 9/19/2014





<b>Location:</b> Conway Ranch Subdivision	
Photopoint: 13b	Bearing: N
<b>Details:</b> SE corner of Lot 25	•
<b>Latitude</b> : 38.054351°	<b>Longitude:</b> -119.150108°
Photographer: Aaron Johnson	Date Captured: 9/19/2014





Location: Conway Ranch Subdivision		
Photopoint: 14a	Bearing: S	
<b>Details:</b> NE corner of Lot 25 on Wilson Creek Road		
<b>Latitude</b> : 38.05477°	<b>Longitude:</b> -119.150108°	
Photographer: Aaron Johnson	Date Captured: 9/19/2014	





Location: Conway Ranch Subdivision		
Photopoint: 14b	Bearing: E	
<b>Details:</b> NE corner of Lot 25 on Wilson Creek Road		
<b>Latitude</b> : 38.05477°	<b>Longitude:</b> -119.150108°	
Photographer: Aaron Johnson	<b>Date Captured:</b> 9/19/2014	





Location: Conway Ranch Subdivision		
Photopoint: 14c	Bearing: W	
<b>Details:</b> NE corner of Lot 25 on Wilson Creek Road		
<b>Latitude</b> : 38.05477°	<b>Longitude:</b> -119.150108°	
Photographer: Aaron Johnson	<b>Date Captured:</b> 9/19/2014	

#### **Conway & Mattly Ranches Conservation Easement**

Stewardship Program





Location: Conway Ranch Subdivision		
Photopoint: 14d	Bearing: NE	
<b>Details:</b> Pipes located on Lots 26 and 27		
<b>Latitude</b> : 38.05477°	<b>Longitude:</b> -119.150108°	
Photographer: Aaron Johnson	Date Captured: 9/19/2014	





Location: Conway Ranch Subdivision		
Photopoint: 14e	Bearing: W	
<b>Details:</b> Trail on property on Lot 26 leading to south Lundy Circle		
<b>Latitude</b> : 38.05477°	<b>Longitude:</b> -119.150108°	
Photographer: Aaron Johnson	Date Captured: 9/19/2014	





Location: Conway Ranch Subdivision		
Photopoint: 14f	Bearing: W	
<b>Details:</b> Fire hydrant located on Lot 25. Similar hydrants are located throughout subdivision area		
<b>Latitude</b> : 38.05477°	<b>Longitude:</b> -119.150108°	
Photographer: Aaron Johnson	Date Captured: 9/19/2014	

#### **Conway & Mattly Ranches Conservation Easement**

Stewardship Program





Location: Conway Ranch Subdivision		
Photopoint: 14g	Bearing: W	
<b>Details:</b> Utility hookup located on Lot 25; these are located on each lot of the subdivision		
<b>Latitude</b> : 38.05477°	<b>Longitude:</b> -119.150108°	
Photographer: Aaron Johnson	Date Captured: 9/19/2014	

#### **Conway & Mattly Ranches Conservation Easement**

Stewardship Program





Location: Conway Ranch Subdivision		
<b>Photopoint:</b> 15a	Bearing: W	
<b>Details:</b> NW corner of Lot 20 on Wilson Creek Road		
<b>Latitude</b> : 38.054772°	<b>Longitude:</b> -119.148715°	
Photographer: Aaron Johnson	Date Captured: 9/19/2014	





Location: Conway Ranch Subdivision		
<b>Photopoint:</b> 15b	Bearing: S	
<b>Details:</b> NW corner of Lot 20 on Wilson Creek Road		
<b>Latitude</b> : 38.054772°	<b>Longitude:</b> -119.148715°	
Photographer: Aaron Johnson	Date Captured: 9/19/2014	





Location: Conway Ranch Subdivision		
Photopoint: 15c	Bearing: E	
<b>Details:</b> NW corner of Lot 20 on Wilson Creek Road		
<b>Latitude</b> : 38.054772°	<b>Longitude:</b> -119.148715°	
Photographer: Aaron Johnson	<b>Date Captured:</b> 9/19/2014	





Location: Conway Ranch Subdivision		
Photopoint: 15d	Bearing: N	
<b>Details:</b> NW corner of Lot 20 on Wilson Creek Road, view over property		
<b>Latitude</b> : 38.054772°	<b>Longitude:</b> -119.148715°	
Photographer: Aaron Johnson	<b>Date Captured:</b> 9/19/2014	





Location: Conway Ranch Subdivision		
Photopoint: 16a	Bearing: N	
<b>Details:</b> SW corner of Lot 20 at southern property boundary		
<b>Latitude</b> : 38.05435°	<b>Longitude:</b> -119.148719°	
Photographer: Aaron Johnson	<b>Date Captured:</b> 9/19/2014	





Location: Conway Ranch Subdivision		
Photopoint: 16b	Bearing: E	
<b>Details:</b> SW corner of Lot 20 at southern property boundary		
<b>Latitude</b> : 38.05435°	<b>Longitude:</b> -119.148719°	
Photographer: Aaron Johnson	<b>Date Captured:</b> 9/19/2014	





Location: Conway Ranch Subdivision		
Photopoint: 17a	Bearing: W	
<b>Details:</b> SE corner of Lot 18 at southern property boundary		
<b>Latitude</b> : 38.05435°	<b>Longitude:</b> -119.147677°	
Photographer: Aaron Johnson	<b>Date Captured:</b> 9/19/2014	





Location: Conway Ranch Subdivision		
<b>Photopoint:</b> 17b	Bearing: N	
<b>Details:</b> SE corner of Lot 18 at southern property boundary		
<b>Latitude</b> : 38.05435°	<b>Longitude:</b> -119.147677°	
Photographer: Aaron Johnson	<b>Date Captured:</b> 9/19/2014	





Location: Conway Ranch Subdivision		
Photopoint: 18a	Bearing: S	
<b>Details:</b> NE corner of Lot 18 on Wilson Creek Road		
<b>Latitude</b> : 38.054773°	<b>Longitude:</b> -119.147681°	
Photographer: Aaron Johnson	Date Captured: 9/19/2014	





Location: Conway Ranch Subdivision		
Photopoint: 18b	Bearing: S	
<b>Details:</b> NE corner of Lot 18 on Wilson Creek Road		
<b>Latitude</b> : 38.054773°	<b>Longitude:</b> -119.147681°	
Photographer: Aaron Johnson	<b>Date Captured:</b> 9/19/2014	






Location: Conway Ranch Subdivision		
Photopoint: 18c	Bearing: W	
<b>Details:</b> NE corner of Lot 18 on Wilson Creek Road		
<b>Latitude</b> : 38.054773°	<b>Longitude:</b> -119.147681°	
Photographer: Aaron Johnson	<b>Date Captured:</b> 9/19/2014	





Location: Conway Ranch Subdivision		
Photopoint: 18d	Bearing: N	
<b>Details:</b> NE corner of Lot 18 on Wilson Creek Road		
<b>Latitude</b> : 38.054773°	<b>Longitude:</b> -119.147681°	
Photographer: Aaron Johnson	<b>Date Captured:</b> 9/19/2014	





Location: Conway Ranch Subdivision		
Photopoint: 19a	Bearing: W	
<b>Details:</b> Intersection of Conway Road and Wilson Creek Road		
<b>Latitude</b> : 38.054895°	<b>Longitude:</b> -119.146871°	
Photographer: Aaron Johnson	Date Captured: 9/19/2014	





Location: Conway Ranch Subdivision		
Photopoint: 19b	Bearing: SE	
<b>Details:</b> Intersection of Conway Road and Wilson Creek Road		
<b>Latitude</b> : 38.054895°	<b>Longitude:</b> -119.146871°	
Photographer: Aaron Johnson	Date Captured: 9/19/2014	





Location: Conway Ranch Subdivision		
Photopoint: 19c	Bearing: N	
<b>Details:</b> Intersection of Conway Road and Wilson Creek Road		
<b>Latitude</b> : 38.054895°	<b>Longitude:</b> -119.146871°	
Photographer: Aaron Johnson	Date Captured: 6/20/2014	





Location: Conway Ranch Subdivision		
Photopoint: 20a	Bearing: W	
Details: Intersection of Conway Road and Glacier Canyon Road		
<b>Latitude</b> : 38.05587°	<b>Longitude:</b> -119.147376°	
Photographer: Aaron Johnson	Date Captured: 7/8/2014	





Location: Conway Ranch Subdivision		
Photopoint: 20b	Bearing: W	
Details: Intersection of Conway Road and Glacier Canyon Road		
<b>Latitude</b> : 38.05587°	<b>Longitude:</b> -119.147376°	
Photographer: Aaron Johnson	Date Captured: 6/20/2014	





Location: Conway Ranch Subdivision		
Photopoint: 21a	Bearing: W	
Details: Intersection of Conway Road and Bodie Circle		
<b>Latitude</b> : 38.056826°	<b>Longitude:</b> -119.147992°	
Photographer: Aaron Johnson	Date Captured: 6/20/2014	





Location: Conway Ranch Subdivision		
Photopoint: 21b	Bearing: W	
Details: Intersection of Conway Road and Bodie Circle		
<b>Latitude</b> : 38.056826°	<b>Longitude:</b> -119.147992°	
Photographer: Aaron Johnson	<b>Date Captured:</b> 7/8/2014	





Location: Conway Ranch Subdivision	
Photopoint: 22	Bearing: N
<b>Details:</b> Two track road leading to Lot 108 from Bodie Circle	
<b>Latitude</b> : 38.057479 °	<b>Longitude:</b> -119.147504 °
Photographer: Aaron Johnson	Date Captured: 7/8/2014





Location: Conway Ranch Subdivision	
Photopoint: 23a	Bearing: SE
<b>Details:</b> Intersection of Conway and Glacier Canyon Road (northern)	
<b>Latitude</b> : 38.057681°	<b>Longitude:</b> -119.149376°
Photographer: Aaron Johnson	Date Captured: 6/20/2014





Location: Conway Ranch Subdivision	
Photopoint: 23b	Bearing: SW
<b>Details:</b> Intersection of Conway and Glacier Canyon Road (northern)	
<b>Latitude</b> : 38.057681°	<b>Longitude:</b> -119.149376°
Photographer: Aaron Johnson	Date Captured: 6/20/2014





Location: Conway Ranch Subdivision	
Photopoint: 23c	Bearing: NW
<b>Details:</b> Intersection of Conway and Glacier Canyon Road (northern)	
<b>Latitude</b> : 38.057681°	<b>Longitude:</b> -119.149376°
Photographer: Aaron Johnson	Date Captured: 6/20/2014





Location: Conway Ranch Subdivision	
Photopoint: 24a	Bearing: SW
<b>Details:</b> UNAVCO sensor at northern end of Conway Road	
<b>Latitude</b> : 38.057941°	<b>Longitude:</b> -119.15015°
Photographer: Aaron Johnson	Date Captured: 9/19/2014





Location: Conway Ranch Subdivision	
Photopoint: 24	Bearing: NW
<b>Details:</b> Utility connection box on subdivision lot near northern end of Conway Road	
<b>Latitude</b> : 38.057941°	<b>Longitude:</b> -119.15015°
Photographer: Aaron Johnson	Date Captured: 6/20/2014





<b>Location:</b> Conway Ranch Subdivision	
Photopoint: 25a	Bearing: NE
<b>Details:</b> Lundy Circle	
<b>Latitude</b> : 38.055952°	<b>Longitude:</b> -119.149492°
Photographer: Aaron Johnson	Date Captured: 6/20/2014





Location: Conway Ranch Subdivision	
Photopoint: 25b	Bearing: NE
<b>Details:</b> Lundy Circle (note: vehicles removed)	
<b>Latitude</b> : 38.055952°	<b>Longitude:</b> -119.149492°
Photographer: Aaron Johnson	Date Captured: 6/20/2014





Location: Conway Ranch Subdivision	
Photopoint: 26	Bearing: S
<b>Details:</b> Trucks parked on Conway Road	
<b>Latitude</b> : 38.057343°	<b>Longitude:</b> -119.148619°
Photographer: Aaron Johnson	Date Captured: 6/20/2014